



ORANGE MEMORIAL PARK MASTER PLAN CITY OF SOUTH SAN FRANCISCO ADOPTED FEBRUARY 22, 2023



ORANGE MEMORIAL PARK MASTER PLAN

Adopted February 22, 2023



ACKNOWLEDGEMENTS

Mayor and City Council

Flor Nicolas, Mayor Mark Nagales, Vice Mayor Mark Addiego, Council Member James Coleman, Council Member Eddie Flores, Council Member

Parks and Recreation Commission

William Lock, Chair Steven Firpo, Vice Chair Ruth DeNardi, Secretary Michael Aires (2019-2021) Betty Battaglia Kristy Camacho Brittany Burgo (beginning 2/2022) Robert Uy

Consultant Team

Brian Fletcher, President Zach Katz, Job Captain Nate Ritchie, Project Manager Dania Castro, Project Designer Alice Deng, Project Designer

City Staff

Philip Vitale, Cap. Projects Deputy Director Greg Mediati, P & R Director Sharon Ranals, Assistant City Manager Jacob Gilchrist, Director of Capital Projects Angela Duldulao, Recreation Manager Brian Noce, Acting Supervisor Devin Stenhouse, Recreation Supervisor Veronica Ortiz, Rec. & Comm. Services Program Coordinator Laura Armanino, Rec. & Comm. Services Supervisor Ercie Santos, Cultural Arts Specialist Mike Mulkerrins, Rec. & Comm. Services Supervisor Austin Navarro, Rec. & Comm. Services Coordinator Kelli Jo Cullinan, Rec. & Comm. Services Rec. Supervisor Bill Stridbeck, Rec. & Comm. Services Coordinator Marcus Nava, Aquatics Club Coach Erin O'Brien, Rec. & Comm. Services Supervisor Joshua Richardson, Parks Division Manager Zachary Kust, Parks Maintenance Supervisor Brandon Cutajar, Parks Maintenance Supervisor Adena Friedman, Principal Planner Nell Selander, Econ. & Comm. Development Director Kari Jung, Administrative Assistant II Catherine Misener, Administrative Assistant II Kimberly Morrison, Assistant Supervisor Brian Crume, Facilities Manager



TABLE OF CONTENTS

EXECUTIVE S	SUMMARY
1. INTRODUCTION & BACKGROUND	
•	Introduction
•	Site Context
•	History
•	2007 Master Plan Summary
•	Current Master Plan Goals
2. SITE UNDERSTANDING	
•	Existing Conditions
•	Site Reconnaissance and Analysis
•	Opportunities & Constraints
3. OUTREAC	H PROCESS
•	Overview
•	Public Outreach
•	Stakeholder and Committee Meetings
•	Survey Data Collection
4. CONCEPT	PLANS
•	Overview
•	Design Alternatives
•	Preferred Plan
•	Lighting/Artificial Turf
•	Signage Program
5. IMPLEMENTATION	
•	Cost Estimate
•	Funding Sources
6. APPENDIX	
•	Appendix A - Meeting Summaries
•	Appendix B - Survey Results Summaries
•	Appendix C - Design Alternatives
•	Appendix D - Preferred Concept Plan
•	Appendix E - Cost Estimates
•	Appendix F - Park Materials Board
•	Appendix G - Signage Program

EXECUTIVE SUMMARY

EXECUTIVE SUMMARY

Orange Memorial park is one the City's largest and most widely used parks. The City has been updating the master plan about every 15 years and it was time to re-evaluate the park and update the previously developed version completed in 2007. The purpose of updating the master plan was to establish a vision for future improvements and to serve as a point of reference as opportunities and funding become available.

An essential part to a successful master plan is receiving input during development to ensure the plan represents the needs and preferences of project stakeholders and end users. The Orange Memorial park master plan is a product of feedback received from the local community and several stakeholder groups that were engaged during a series of in-person and online events and meetings.

The concept plan developed is a mix of the community's preferred amenities and vision for the park based on the feedback and input received throughout the process,

An estimate of probable construction costs was developed to assist with allocating funding for improvements. The preferred plan was broken down into phases that allows items to be built independently of one another to the maximum extent possible so that the project could be constructed as monies became available.



Site Photo - Park entry sign at Tennis Drive and Orange Avenue

INTRODUCTION & BACKGROUND

01

1. INTRODUCTION & BACKGROUND

Introduction

Orange Memorial park is one of the treasured parks which city's most multitude of amenities includes а and is home to many citywide events and programs throughout the year. The recent development and growth within South San Francisco, combined with recent upgrades (Stormwater Capture and Field Project) and anticipated projects (Aquatic Center), creates an appropriate opportunity to update the master plan. The intention of the updated master plan is to establish a vision for future improvements and to serve as a point of reference for securing funding as it is made available in the future.



Site Photo - Existing basketball courts and recreation building

Site Context

Orange Memorial park is centrally located in the City of South San Francisco between Orange Avenue and Chestnut Avenue just east of El Camino Real. It is situated between residential neighborhoods to the north, east, and south with a commercial area to the west. Trails adjacent to the park include Centennial Way along the southern edge and Sister Cities Trail parrallel to North Canal Street at the east entrance. The existing park is approximately 31.5 acres, (not including adjacent streets) including the undeveloped 3.5 acre Old Mazzanti property. Although negotiations for the purchase of the Cal Water property, located adjacent to the Mazzanti Property, have stopped, the City is open to resuming negotiations in the future. The size of the park combined with its central location make it a popular destination widely used for recreational and passive activities, Citywide programs, and public events alike. The park is roughly divided into a north side and a south side by the Colma Creek drainage channel with two foot bridges that connect each area. The north side of the park contains the majority of the undeveloped Old Mazzanti property.



Figure 1 - Location Map



Figure 2 - Aerial of Orange Memorial park

History

The City Oſ South Francisco was incorporated in 1908. Sixteen years after incorporation, in 1924, the community brought the need for a park and playgrounds to the attention of the City. In 1925 the City secured land for a park when the South San Francisco Land and Improvement Company deeded 20 acres to the City. A few years later, in 1929, the first plan for Orange Memorial park was drawn up and the park was later constructed in unison with the Colma Creek drainage channel in 1933/1934. The South San Francisco Land and Improvement Company deeded an additional 7.8 acres to the city in 1934, another 2 acres in 1947, and in 1969 the City obtained 0.5 acres from the Southern Pacific Company to form the 30.3 acres which is now comprised Orange Memorial park, Orange Of Avenue, Memorial Drive, and Tennis Drive. From its conception, the central location

and size of Orange Memorial park made it a prime asset to the community for social and recreational gatherings. The first building to be constructed on site gatherings accommodate to these was a log cabin, known as the Scout cabin, and was built during the 1930's. The cabin was well utilized as a meeting place for various groups and classes, but was demolished in 2006 due to structural instability and to allow for construction of a new recreation building, basketball courts, and outdoor park restroom. In the 1940's a concrete barbeque was built near the cabin to strengthen the community and neighborhood, although it too was torn down and replaced in 1965 by a group picnic shelter. A couple years later, in 1967, the City Corp Yard was constructed in the park, adjacent to the old Old Mazzanti property, and was the first permanent home of the City's Parks Department.

In later years it was transitioned into artist studios and program storage. The existing tennis court complex was built the following year, followed by the pool building in 1970, and the relocation of the Eternal Flame sculpture to the park from City Hall in 1984. Over the years, the park has been expanded and renovated. The last building to be constructed on the site was the recreation building in 2008 while the Kaboom play area renovation was finished in 2011. The playground is the latest feature to be constructed and completed. In 2015, community outreach and design began for the Stormwater Capture Project which will divert water from Colma Creek and clean it before being utilized for irrigation around the park. Completion of the project is set for 2022 while the completion of the Sports Field Improvement Project on top of the Stormwater Capture Project is set for completion in 2023.



Site Photo - Pool building



Site Photo - Old Mazzanti property





Site Photo - Tennis courts



Site Photo - 'Eternal Flame' sculpture



Site Photo - Recreation building

6 • ORANGE MEMORIAL PARK MASTER PLAN •

1. INTRODUCTION & BACKGROUND



Recently there has been more interest in naturalizing a significant portion of the creek. Specifically the portion of the creek in Orange Park has been well supported by the community. Additionally, planning is currently underway for a new Aquatics Facility that would replace the aging pool along Tennis Drive.

2007 Master Plan Summary

For the previous master plan the City conducted an extensive public outreach campaign including workshops, public meetings, and steering committee meetings in order to create a new vision for the park. Once the planning was complete development process goals were established based on the information gathered. The following is a summary of the goals and programmatic elements of the 2007 Master Plan:

- Unify and connect existing portions of the park currently divided by the Colma Creek drainage channel, existing tree rows, and vehicular routes
- Design park so that it can be built in phases
- Develop a central meeting location for community events and ceremonies
- Develop strong pedestrian circulation throughout site and between primary features of park
- Include additional high quality youth baseball fields
- Include additional high quality soccer field
- Include field lighting in master plan
- Enhance and expand existing bocce ball facilities

- Create a windbreak for protection from prevailing winds
- Incorporate a library/performing arts center into the design
- Allow for future expansion of the pool building
- Provide security lighting and other security features throughout park
- Add more seating and picnic areas
- Provide a concession/storage building for soccer and baseball
- Make Colma Creek drainage channel more aesthetically pleasing
- Design park to still accommodate a variety of small and large gatherings and community events
- Add parking in perimeter locations to create more pedestrian friendly conditions
- Design park for low maintenance and good maintenance access
- Use materials that are vandal resistant
- Open up park to create better visibility
- Add an entrance to the park off Chestnut Avenue / Mission Road intersection and at Commercial Avenue
- Repair or replace the existing sports fields
- Plan for summer camps utilizing the park
- Save as many of the healthy trees as possible

- Remove declining pines and eucalyptus and replace with less messy trees
- Increase pedestrian safety along Orange Avenue
- Design Orange Memorial park so that is ties into adjacent existing and proposed trails and parks
- Build a skate park so that skaters have an appointed place to skate
- Add more sculpture and art throughout the park
- Design more playgrounds into the park, especially near picnic areas
- Design more open spaces that can be used for both passive and active recreation
- Minimize visual intrusion of residential garages along Tennis Drive
- Enhance the park entrances
 and community frontages with
 placemaking and landmark features
- Provide accessible playgrounds
- Provide for security surveillance and lighting throughout park
- Maintain visibility of basketball courts
 from Orange Avenue
- Provide permanent soccer field with attractive seating that won't block view for surveillance
- Improve connections to Centennial Way and Sister Cities Linear Park



Site Photo - Sculpture Garden

Current Master Plan Goals

This master plan update for Orange Memorial park seeks to achieve the following goals:

- Engage the community and stakeholders to better understand desired amenities and improvements.
- Develop a master plan to help guide future park improvements.
- Incorporate and study impacts of current and proposed projects within the park limits.
- Determine the best use of underutilized areas of the park including the former Old Mazzanti property

These goals were achieved through an extensive master planning process which is described in the following sections. To ensure the master plan was responsive to current community needs and desires, a series of meetings were organized to collect feedback from the public and stakeholders. Additional input was gathered through printed and online surveys.

SITE UNDERSTANDING

02

Overview

Many changes have taken place in the 15 years that have passed since the previous master plan; both within the community and the park itself. The City of South San Francisco has grown from a population of 61,000 to almost 67,600 and the needs and desires of the community have changed with the population. Park improvements have been completed since the previous master plan with the addition of a new playground, skatepark, the completion of the recreation center including two new basketball courts and restroom facilities and the removal of the existing buildings on the Old Mazzanti property. The Stormwater Project, Capture at the southeast guadrant, is currently under construction



Site Photo - Picnic shelter



Site Photo - Skate park

with the Sports Field Improvement Project to follow. The final project will include new lighting, synthetic turf fields (striping will make provisions for one adult baseball diamond, one adult softball diamond, two youth baseball diamonds, two adult soccer fields, two junior soccer fields, and four youth soccer fields), a concession stand, and enhanced furnishings and planting. Lastly, planning is currently underway for a new Aquatics Facility.

In addition to the development mentioned above, the park also includes tennis courts, bocce ball courts, an indoor pool, the artist studios, walking trails, picnic areas, a picnic shelter, the Sculpture Garden, various



Site Photo - Colma Creek drainage channel



Site Photo - Kaboom playground
OCITY OF SOUTH SAN FRANCISCO • 11

children play areas, and open space for both passive and active recreation. Furthermore, Orange Memorial park serves as the location for city organized events and various other public/private events.


Site Reconnaissance and Analysis

A site visit was conducted in May 2021. The purpose of the visit was to familiarize team members with the location, condition, and context of the site. While at the site, Callander Associates reviewed existing relationships between park elements and analyzed the opportunities and constraints of the site. Team members walked the site, observed park users patterns, and compiled a photo log of the site. Although the Stormwater Capture Project had already begun construction, the Callander team was able to examine the area and adjacent features. All of this information was cataloged for use throughout the process.


Opportunities and Constraints

The identified opportunities and constraints for the development and expansion of Orange Memorial park determined by the site analysis and presented to the City and public for input are as follows:

The 3.5 acre old Old Mazzanti property, the artist studios and the skate park/City material storage area present the three greatest potential areas of expansion. All 3 areas are either undeveloped or under-utilized and when combined would add 5 acres of usable park space. They are all linked to each other and the Old Mazzanti property is the ideal location for additional sports fields and open space while removing the skate park and artist studio would create an opportunity to open up access to this part of the park.



Site Photos - Site reconnaissance data collection



2. SITE UNDERSTANDING



Figure 4 - Opportunities and Constraints Plan

Opportunities

- Strengthen pedestrian connection between both sides of the park.
- Naturalize a portion of Colma Creek to enhance park experience and relationship between Colma Creek and Orange Memorial park.
- Potentially renovate or relocate artist studios.
- Utilize Old Mazzanti property to expand park for additional recreation space.
- Utilize and strengthen sight lines and pedestrian corridors through the park.

Constraints

- The visual appearance and division of the park from the Colma Creek drainage channel.
- Unsafe crossings for pedestrians within streets and parking areas.
- Lack of access points and visibility to Centennial Way Trail.
- Skate park location is not ideal as is, it conflicts with potential park expansion.

O 3 O U T R E A C H P R O C E S S

Overview

An essential part to a successful South San Francisco master plan is receiving input during development to ensure the plan represents the needs and preferences of project stakeholders and end users. The Orange Memorial park master plan is a product of feedback received from the local community and several stakeholder groups that were engaged during a series of in-person and online events and meetings. The events and meetings took place over several months where the same participants had the opportunity to monitor progress and ensure their voices were being heard. The outreach process was designed to gather broad preferences at first and slowly refine the design documents in response to the comments received. In the beginning of the process, outreach participants were encouraged to express

their ideas and desires without a preformed agenda. Only after initial feedback was received were design alternatives prepared. The design alternatives were eventually critiqued and refined into a single preferred alternative, which was further vetted through more review. In order to maximize efficiency, the outreach process for updating the Orange Memorial park master plan was combined with outreach for updating the City's Centennial Way master plan. Both projects were similar and the combined effort worked to broaden public interest and reach a larger audience.

Components of the outreach process are described in the following sections. Summaries of outreach meetings are provided in Appendix A.

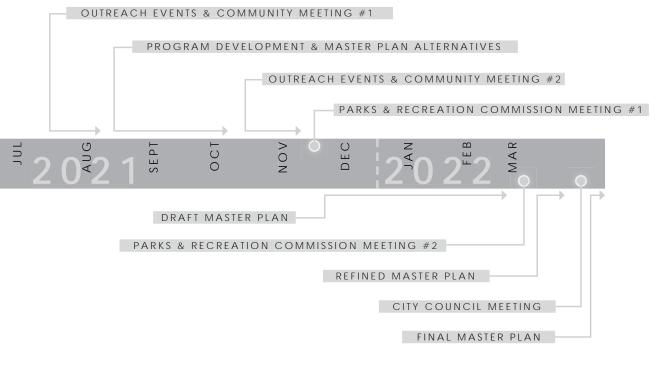


Figure 5 - Project Process DiagramCITY OF SOUTH SAN FRANCISCO • 15

Public Outreach

Pop-up Events

In order to have a successful South San Francisco outreach program it is necessary to get the word out. In addition to announcements delivered via the City's website, social media platforms, email newsletters, and publications, the design team attended various public events to engage with the community. These popup events included Movie Night at Orange Park, the Parks and Recreation July Field Day event, the City Hall Birthday Celebration, and Halloween at Orange Park. During the pop-up events, the design team handed out flyers, collected feedback, and advertised upcoming community meetings.

Graphics Displays

To augment the meetings described below,

the City also posted master plan graphics at various locations throughout the City and asked the public to comment by answering survey questions. Displays were posted at the Orange Memorial Pool, Roberta Cerri Teglia Center (formerly known as Magnolia Senior Center), and Municipal Services Building.

Community Meeting #1

At the first open house, the City and design team introduced the master plan process by sharing the project background and goals. After reviewing a site analysis showing opportunities and constraints, the public was asked to vote on images that represented potential site amenities that they wanted to see in the forthcoming concept plans. General comments and ideas were also documented with written notes.

3 Master Plans, 1 Process Help Envision your Community

ARTS + TRAIL + PARK

Open House Event 🧹 We Want to Hear from You!

Saturday, August 14, 2021 10:00 am - 1:00 pm

Joseph A. Fernekes Building in Orange Memorial Park 781 Tennis Drive South San Francisco, CA 94080 Please take a few minutes to complete the following online surveys. Either scan the QR codes or use the web links provided below.







https://www.surveymonkey.com/r/ centennialwaytrail

Figure 6 - Open House Handout

3. OUTREACH PROCESS



Outreach Photo - Pop up event #2, Parks and Recreation July Field Day event

Community Meeting #2

At the second open house, the community was presented with two alternatives for the park. It was decided to segment the northern portion of the park into two areas to help facilitate more structured feedback from the community. Everything west from Eucalyptus Avenue was considered Area A. Area B was considered everything east of Eucalyptus Avenue including Colma Creek. The design alternatives were based on feedback received during the first community meeting. Preferences for each alternative were collected through survey questions and written notes.

The key differences between the alternatives are as follows: Area A in Alternative 1 included a new bike pump track, skate park, parking lot and partial artist studio which is about one-third smaller than the existing studio. Area B included the restoration of Colma Creek. A new parks facility was proposed south of Colma Creek

across from the Old Mazzanti property. Area A in Alternative 2 included a youth multi-purpose field, restroom, sports and parking lot. Area B included the expansion of the Sculpture Garden, a market/event walk and fitness court. A new community garden and greenhouse was proposed south of Colma Creek across from the Old Mazzanti property. Both alternatives included variations of additional picnic areas and connections to Chestnut Avenue in Area A. New pickleball courts, additional picnic areas, unprogrammed turf areas, a shade shelter/outdoor theater, an all abilities playground, and a new swim center were included in both alternatives for Area B. Eliminating vehicular routes in the inner portion of the northern portion of the park was well favored and allows for better pedestrian connectivity between areas.

The design alternatives are provided in Appendix C for reference.



Figure 7 - Preliminary Design Alternatives

18 • ORANGE MEMORIAL PARK MASTER PLAN • ·

3. OUTREACH PROCESS



Parks and Recreation Commission Meeting #1

The design team presented a summary of the public outreach process and comments received to the Parks and Recreation Commission, along with the design alternatives that had been developed for each opportunity area. The Commission provided further input, which was used to develop a preferred plan.

Parks and Recreation Commission Meeting #2

During a second meeting with the Commission, a preferred plan was presented for the entire trail corridor along with a written master plan report. Commission comments were recorded and used to further refine the master plan documents.

Outreach Photo - Community Open House #1

City Council Meeting

A presentation summarizing the entire outreach process was presented to the City Council along with the master plan documents. The Council was asked to provide comments on the master plan, which were incorporated before the final document was adopted.

Stakeholder and Committee Meetings

In addition to the community events and meetings described above, the design team gave presentations to several stakeholder groups and committees throughout the outreach process. All the groups were asked to provide feedback, which was combined with input received during public outreach. The City organized meetings with four stakeholder groups. Members of each stakeholder group are listed below and each meeting included representation from the City Manager's office:

- Property and Landowners: Members of this group included BART, developers involved in new projects along the trail corridor, Kaiser Hospital, San Mateo County, Cal Water, Barbara Butler, Colma Creek Visioning Group, and the City of San Bruno and Town of Colma.
- Community: This group represented the South San Francisco Unified School District, Boys and Girls Club, Mothers Club, Park Lane Apartments, Youth Advisory Council, Community Garden Group, Special Needs Group, Dog Owners Group, Artist Studio Users, Cultural Arts Commission, and South San Francisco Friends of Parks and Recreation.
- Recreation: This group included representatives for Soccer, Softball/ Baseball, Swimming, Bocce Ball, Pickleball, Tennis, Outdoor Fitness, Seniors, Skateboarders, and BMX Bike Riders.
- City Staff: Staff members representing various City departments and programs were gathered including representatives from Park Maintenance, Facility Maintenance,

Recreation (including Aquatics, Childcare, Recreation Classes, Cultural Arts, Rentals, Seniors, Sports, Special Events/Publicity), and Economic and Community Development.

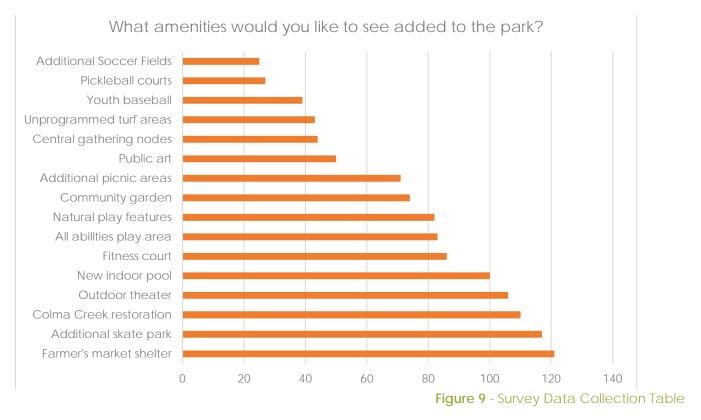
The design team met with each stakeholder group twice in virtual meetings to present the project and collect comments. Although not every member was present during the stakeholder meetings, everyone that received an invitation was provided with a written meeting summary and encouraged to fill out an online survey.

Master plan design documents were also shared at meetings with different City committees. Presentations were given to the Bicycle and Pedestrian Advisory





3. OUTREACH PROCESS



Committee during regular meetings for those groups. This meeting was intended to give the group an overview of the master plan update process and offered a way to receive even more feedback.

Survey Data Collection

The purpose of the outreach process described above was to collect input that would guide master plan development. During the outreach process, the primary means of gathering feedback was through a series of surveys. Surveys were offered to event and meeting participants, and also advertised to the general public through flyers, newsletters, social media platforms, City publications, and the City's website.

The initial survey was released prior to Community Meeting #1 and asked participants to rank potential park amenities and also provide their own ideas for how they would like the park to be improved. The survey was offered online and also in paper format at Community Meeting #1. Survey questions were also integrated into the Agents of Discovery app, which was tailored to a younger audience and allowed input through a scavenger hunt format.

The second survey was released prior to Community Meeting #2 and provided a means of collecting comments on preliminary design alternatives for each identified area of the park. The survey was offered online and also in paper format at the community meeting. The online version of the survey was converted to Spanish, in order to reach a wider audience.

A key component of the second survey was to determine the community's and stakeholders preferred location for a new skate park, bike pump track and sports fields. The input provided about the preferred location of these amenities was incorporated into the preferred concepts for Orange Memorial park and Centennial Trail.

A summary of the survey results is presented in the Appendix B.

04 CONCEPT PLANS

4. CONCEPT PLANS

Overview

The concept plan described in the following sections is the product of the outreach process and is intended to serve as a general framework for future improvements of Orange Memorial park. The selection and placement of amenities is based on the feedback received from the public, stakeholders, and committees that participated in outreach meetings and events. The drawings are not meant to show final designs for improvements, but to provide general direction and inspiration. Detailed design development would be necessary prior to implementing improvements.

Preferred Plan

The preferred plan is shown in Appendix D and described below. Based on the feedback and input received throughout the process the preferred plan is a mix of amenities from both alternatives. The proposed pedestrian connections from Chestnut Avenue and the existing community gardens on Commercial Ave to the park will provide desired access to this part of the park. Although the acquisition of the Cal Water property is not being pursued at the moment, Cal Water is receptive to further discussions about pedestrian access along their property. Any future work will require coordination with Cal Water.



Figure 10 - Perspective of proposed shade shelter/theater and all abilities playground



Figure 11 - Preferred Concept Plan

4. CONCEPT PLANS





Figure 12 - Conceptual perspective of Colma Creek Restoration

There was not a clear favorite between Area A alternatives amongst the community, however when given the option, there was a strong preference to locate the sports fields at Orange Memorial park rather than along Centennial Trail. Additionally, placing multi-purpose fields on the Old Mazzanti property keeps the park open to future 26 • ORANGE MEMORIAL PARK MASTER PLAN • — connections to the Cal Water property if it is acquired in the future. The multi-purpose field layout allows for one youth baseball field, one Bronco baseball field (ages 11-12) and one U-12 soccer field. Although baseball fields are shown, the area is reserved for sports fields in general and it will need to be analyzed which sports to

4. CONCEPT PLANS



implement based on community needs at the time of development. New parking was provided to accommodate the influx of users to this area of the park. The picnic area to the west of the fields was redesigned to provide a larger, more contiguous space and additional picnic areas were provided in between both ball fields. A hierarchy of pathways will be provided throughout the park to accommodate various users and passive opportunities. Walkway loops will include mile markers while pathways for maintenance access will be a minimum 12 feet wide and culminate with space for turnarounds.

The central connection from Eucalyptus Avenue to the bridge across Colma Creek eliminated the loop road to strengthen this pedestrian corridor and create a centrally located gathering node/plaza for park users. In addition, the redesign allowed for an additional picnic area to be located adjacent to the bocce ball courts and six pickleball courts. The increase in pickleball courts from what was provided on the initial alternatives will meet the anticipated growth of the sport. The main features from the Area B alternatives that were favored were the restoration of Colma Creek, the market/ event walk and the fitness court. The idea of beautifying the creek and providing an accessible space that can be used for educational and passive opportunities was very enticing to the community and

stakeholders. The design had to be slightly modified to work in cohesion with the layout of the multi-purpose field, but for the most part remained unchanged from the originally proposed design. Most of the creek widening would occur on the northern side because of the space limitations from the Stormwater Capture Project. The flexible design of the market/event walk provides a space for farmer's markets and events while providing picnic and seating when events aren't being held. While there wasn't enough space for an outdoor fitness court, an indoor fitness center is expected to be included within the new swim center and additional fitness stations are planned along the adjacent Centennial Trail.

All ability play was critical to the community, stakeholders, City and



Figure 13 - Market/Event Walk Elevation

4. CONCEPT PLANS

committees. The proposed playground is roughly the same size of the Red Morton Magical Bridge Playground in Redwood City (approximately 0.70 acres). The proposed shade shelter/outdoor theater and unprogrammed turf area are spacious and provide an area for the City to hold organized events. Although the turf area was slightly reduced in size, it's large enough for a U-12 soccer field. The entry plaza along Orange Avenue not only creates a better connection within the park. but also develops a main entrance to the park. Smaller entrance nodes have been provided along Orange Avenue to match the design of the new sports fields to the south.

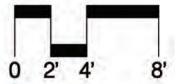
Community members expressed their love for the existing pool and hope that it stays open if a new swim center should be constructed. The new swim center location along Orange Avenue will allow for the existing pool to continue to operate during its construction. Alongside the swim center design, a thorough study had been done to determine the best location within the park to relocate the Veteran's Memorial. The preferred location was determined by its high visibility along Orange Ave but also this location provides enough space to accommodate roughly 120 guest for any type of Veteran events and gatherings.

After further discussions and outreach to stakeholders it was determined that skate spaces would be more desirable than a traditional skate park. Various spaces outside of the main pedestrian routes throughout the park can act as skate spaces such as the central



market walk shelter

— concrete seatwall



gathering node/plaza at Orange Avenue and west of the bocce ball courts.

The majority of the layout of the southern portion of the park will remain unchanged. The Stormwater Capture Project is nearing completion while the Sports Field Improvement Project will be completed soon there after. Due to the fact that park will be expanding, it was important to keep a park facility onsite to store maintenance equipment and material. A new parks facility is proposed south of Colma Creek across from the Old Mazzanti property adjacent to the stormwater capture maintenance driveway. Small artist studios/ maker spaces are also proposed adjacent









Figure 15 - Youth Multi-Purpose Fields

to the park facility with the intention of continuing to provide on-site opportunities for artists although at a smaller scale.

Smaller features of the southern portion of the park addressed were renovating the existing playground, picnic shelter and restroom in place. These features are reaching the end of their functional lifespan and will be in need of renovation in the near future.

Refer to Appendix F for the complete updated materials standards for the park. The planting material has been updated to more drought resistant and low maintenance species while the furnishings standards have been updated for a more modern park look.

Lighting/Artificial Turf

Installing lighting and artificial turf on the sports fields at Orange Memorial park has been a topic brought up by community members throughout the process. The Sports Field Improvement Project slated to be finished in 2023 will provide much needed illuminated fields for the community. Sports stakeholder group members have expressed desire that any new fields should be illuminated to expand practice time after normal work hours.

Having both lighting and artificial turf would expand the usable hours in a day and the days per year that games can be played. With the artificial turf, games would not have to be canceled because the fields are still too wet from rainstorms. Other benefits of artificial turf include reduced maintenance costs and reduction of water usage. Potential light pollution to adjacent residents may be mitigated through the use off cut-out style fixtures that maximize control of light spill. Additional studies and outreach will have to be conducted in order to determine the feasibility of lighted fields in this location. For this master plan, natural turf fields were included in the estimate. The installation of artificial turf and lighting have been included as an additional alternate for City estimating purposes and are included in the overall estimate.

Signage Program

City-wide Park Signage Program

With the signs at Orange Memorial park in need of an upgrade, the City decided to use this opportunity to develop a family of signs that can be used at all park facilities. Currently the City has a mixture of signs that vary at each park location and would like to create a unified park system through its signage.

Inspiration images were compiled of various signage around the Bay including existing South San Francisco parks and features that define the City. Two alternatives were ultimately developed. The final designs were inspired by the shapes of the San Bruno mountains.



Figure 16 - Inspiration Images

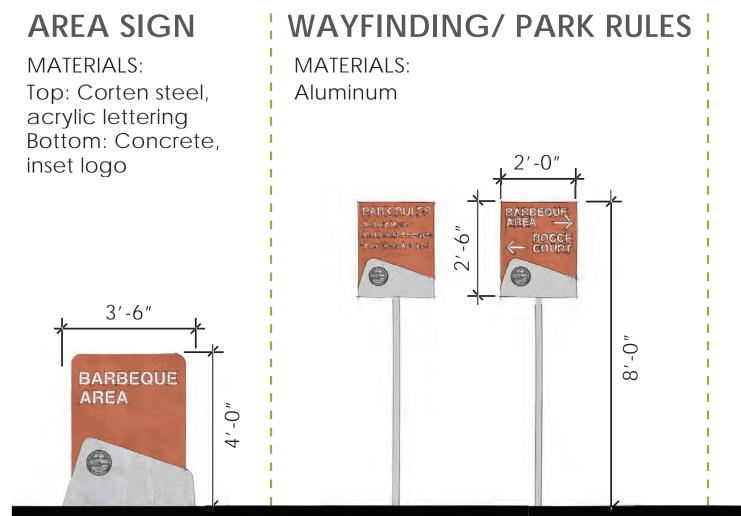


Figure 17 - Signage Family Final Design

4. CONCEPT PLANS




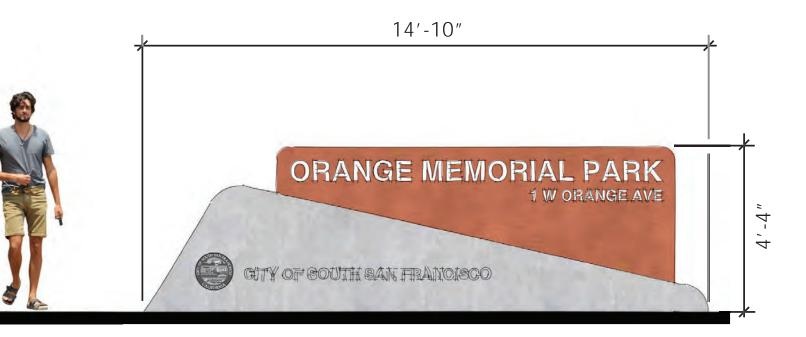


Figure 18 - Inspiration Images

ENTRY SIGN

MATERIALS: Top: Corten steel, acrylic lettering Bottom: Concrete, inset lettering and logo



IMPLEMENTATION

05

5. IMPLEMENTATION

Cost Estimate

To assist with developing a phasing strategy and allocating funding for improvements, an estimate of probable construction costs was prepared for the preferred plan and brokendownintoareas(seediagrambelow). The areas were separated in a manner that allowed items to be built independently of one another to the maximum extent possible so that the project could be constructed as monies became available. The City has allocated a budget for the new aquatic center (area 1) of \$49 million. Since the design of this project is currently out to RFP, these costs have not been developed. Dollar figures are based on current (2023) construction costs and are expected to increase over time due to inflation. When budgeting for implementation, it is recommended to add 6% inflation for every year after 2023. The total estimated cost for each area is summarized below. A more detailed cost breakdown for each phase is provided in Appendix E.

Funding Sources

Funding for improvements outlined in this master plan would likely need to come from a mix of local municipal sources and external grant applications. Potential funding sources for elements of the master plan could include the California Land and Water Conservation Fund Program, local and private donations, and park dedication fees from local developments. However, when grant opportunities arise, they will be easier to apply for now that desired improvements are defined and documented.

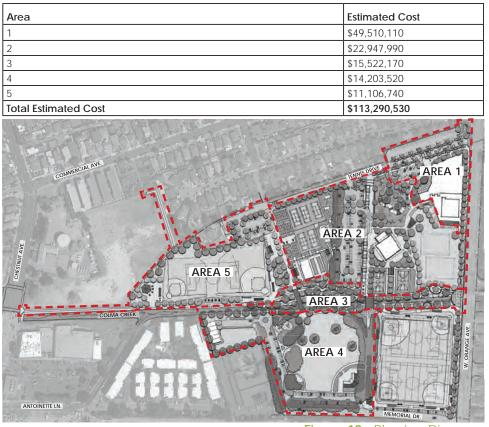


Figure 19 - Phasing Diagram

06 APPENDIX

APPENDIX A

Meeting Summaries



Revised August 5, 2021

Meeting Summary

Centennial Way Trail & Orange Memorial Park Master Plan Update

RE: Stakeholder Meeting Date: July 28, 2021

Time: 2:30 – 4:00 pm

Attendees: City of South San Francisco (City)

Philip Vitale, philip.vitale@ssf.net Sharon Ranals, sharon.ranals@ssf.net Jacob Gilchrist, jacob.gilchrist@ssf.net Erin O'Brien, erin.obrien@ssf.net Devin Stenhouse, devin.stenhouse@ssf.net Angela Duldulao, angela.duldulao@ssf.net

Calwater

Ross Moilan, rmoilan@calwater.com Mike Utz, mutz@calwater.com Rob Seeley, rseeley@calwater.com

Barbara Butler Artist-Builder Barbara Butler, barbara@barbarabutler.com

SummerHill Apartment Communities (988 El Camino Real) Elaine Breeze (EB), ebreeze@shapartments.com

L37 (1051 Mission) Brian Baker, brian@l37partners.com

PMA/Lane Partners (Southline) Sabrina Alonso, sabrinaa@pmainc.com

SyRes Properties (410 Noor) Glen Ceridono, gceridono@syresproperties.com

BART

Paul Voix, pvoix@bart.gov

Town of Colma

Angelika Abellana, aabellana@colma.ca.gov

BURLINGAME

1633 Bayshore Highway, Suite 133 Burlingame, CA 94010 650.375.1313 GOLD RIVER 12150 Tributary Point Drive, Suite 140 Gold River, CA 95670 916.985.4366

Centennial Way Trail & Orange Memorial Park Master Plan Update RE: Stakeholder Meeting August 5, 2021 Page 2 of 5

Callander Associates (CALA)

Brian Fletcher, bfletcher@callanderassociates.com Nate Ritchie, nritchie@callanderassociates.com Zach Katz, zkatz@callanderassociates.com

Opportunities and constraints plans for the Centennial Way Trail Master Plan and Orange Memorial Park Master Plan were presented during the meeting to facilitate feedback from stakeholder groups. The following items were discussed and/or decided upon during the meeting.

Item

Action / Due Date

CENTENNIAL WAY TRAIL

The trail master plan is being updated in response to new areas within the trail corridor that are now available for constructing improvements and several adjacent developments that are either planned or under construction.

BART Comments

- 1. Any improvements along the trail corridor would need to be reviewed by BART, but in general improvements are likely acceptable as long as they don't impact the integrity of BART underground tunnels and infrastructure via footings, weight impacts, etc.
 - a. Secure areas must be excluded from study including vent structures and sub-stations. These areas are already fenced off.
- 2. The City could program the plaza at the South San Francisco BART station for events if desired.
 - a. There are precedents at Castro Valley, 24th Street, and 16th Street stations where farmer's market and artisan events are held.
 - b. Additional security for events is sometimes a concern and may need to be paid for by the event organizers.

Developer Comments

- 3. The 410 Noor development will offer mostly studio and 1bedroom apartments for rent, and the typical resident will likely be young and single.
 - a. Private on-site amenities include a gym, lounge, entertainment room, and work from home space.
 - b. A community garden will be available to both residents and the public.
 - c. Desired off-site amenities include access to bike trails, a playground, and a place to take pets.

Item		Action / Due Date
4.	The 1477 Huntington development will provide public access to Centennial Way from Huntington Avenue.	
5.	The 988 El Camino Real development (SummerHill) will likely rent to young adults, either singles or couples.	
	 Private on-site amenities include retail space, a gym, club room, work from home space, hot-tub, BBQ, seating areas, bike parking, and a dog run. 	
	b. A public outdoor fitness park will be constructed along the Centennial Way trail, and the Chestnut Avenue pedestrian crossing will be improved. EB to provide more information on the outdoor fitness park.	Already provided
	c. Bike and scooter rental is not a part of the development plans. However, there are two public bike parking areas at the fitness park that might be able to accommodate bike or scooter rental if needed.	
	d. Desired off-site amenities include places to take pets, flexible spaces for lounging and playing games (i.e., grass mounds, open lawn areas, etc.), cornhole, concrete ping pong tables, basketball, and pickleball.	
6.	The 1051 Mission development is anticipated to house a mixed demographic of working singles and families. About 20% of the units will be affordable housing.	
	a. On-site amenities include a child care facility, retail space, outdoor plaza, parking area that can be programmed for events (farmer's market, food truck, etc.), pedestrian/bike connections to El Camino Real and Mission Road, a footbridge to Kaiser Hospital, playground, fitness court, and sculpture/lawn area.	
	 b. The location of the footbridge to Kaiser has not been finalized and it could move farther north depending on Kaiser's plans for redeveloping their campus. 	
	c. Restoration of Colma Creek to a more natural channel will be explored, including softening up the concrete channel and restoring plant growth.	
	d. Desired off-site amenities include a dog park and bike share stations.	
Town	of Colma	
7.	Colma does not currently have plans for extending the trail north.	
0	There are place for bits large on El Corrige Declushich aculd	

8. There are plans for bike lanes on El Camino Real which could extend south to the South San Francisco city limit.

ORANGE PARK

Plans for a new pool building and the construction of new synthetic turf fields have prompted an update to the park master plan. The City also wants to evaluate what uses are working well and which ones might function better if changed.

Calwater Comments

- 9. Public access from Chestnut Avenue into Orange Park along the Colma Creek channel is desired by the City.
- 10. Access to Orange Park from Commercial Avenue through the City's community gardens and Calwater property is another potential connection that may be beneficial.
- 11. Calwater's treatment plant may expand to process groundwater into drinking water, thus the groundwater area on the south side of the plant is important to protect.
- 12. There are several wells on the property that also need protection.
- 13. An underground water line that crosses under Colma Creek and runs north to the treatment plant must not be impacted.
- 14. Calwater is open to resuming discussions with the City on usage of their property for access to Orange Park.

Barbara Butler Comments

- 15. Barbara is exploring the possibility of renovating the existing artist studios at Orange Park.
 - a. Some of the buildings would be occupied by Barbara and her staff.
 - b. Other buildings could be used for classroom training and mentoring, or rented by other artists.
 - c. The studios could periodically be opened for public access and events.
- 16. The proposed renovation fits within the existing artist studios footprint, but additional space for parking would be desirable.

Other Comments

17. Eucalyptus Avenue could potentially provide a vehicular access to the park from Commercial Avenue if the gate was removed. Impacts to neighboring homes would need to be evaluated first.

Centennial Way Trail & Orange Memorial Park Master Plan Update RE: Stakeholder Meeting August 16, 2021 Page 4 of 4

The information above is CALA's understanding of items discussed and decisions reached during the meeting. CALA is proceeding with the project based on this understanding. If corrections are requested, a revised summary will be issued.

Submitted by:

Dathan Ritelii

Nate Ritchie CALA

cc: All attendees

Adena Friedman, City of South San Francisco, adena.friedman@ssf.net Shawnterra Moore, SSFUSD, smoore@ssfusd.org David Hartman, Boys and Girls Club, dhartman@theclubs.org Nadia Rodriguez, Mothers Club, riley_nadia@yahoo.com Alex Kolcek, Park Lane Apartments, lordoftheisles56@aol.com Henryk De-Rewenda, Community Garden, henrykpan@earthlink.net Ethan Mizzi, Youth Advisory Council, ethanjmizzi@gmail.com Edith Arias, Special Needs Group, ariasedith70@gmail.com Dora Alvarez, Special Needs Group, creamcheesetaco@sbcglobal.net Elvira Valencia, Special Needs Group, elvivalencia92@yahoo.com Martha Guzman, Special Needs Group, mamamarta77@yahoo.com Mary Ann Cruz, Special Needs Group, creamcheesetaco@sbcglobal.net Petra Lopez, Special Needs Group, petralopez@icloud.com Andy Montenegro, Special Needs Group, and rewmontenegro 1994@gmail.com Norma Hernandez, Special Needs Group, nhernandez@abilitypath.org Christopher Espiritu, SSF BPAC, christopher.espiritu@ssf.net Angela Duldulao, Cultural Arts Commission, angela.duldulao@ssf.net Marie Patea, SSF Friends of Parks and Recreation, marie.patea@ssf.net Kelli Jo Cullinan, SSF Friends of Parks and Recreation, kelli.cullinan@ssf.net

Attachments: Outreach Event Flyer and Survey Link, one page Agents of Discovery Game Flyer, one page Outreach Graphic Exhibits, August 2021, three pages

www.callanderassociates.com



Recreate Educate Live+Work Connect Sustain

August 16, 2021

Meeting Summary

Centennial Way Trail & Orange Memorial Park Master Plan Update

RE: Stakeholder Meeting

Date: August 10, 2021

Time: 5:30 – 7:00 pm

Attendees: City of South San Francisco (City)

Philip Vitale, philip.vitale@ssf.net Sharon Ranals, sharon.ranals@ssf.net Greg Mediati, greg.mediati@ssf.net Erin O'Brien, erin.obrien@ssf.net Joshua Richardson, joshua.richardson@ssf.net Mike Mulkerrins, mike.mulkerrins@ssf.net

South San Francisco Unified School District Bill Savidge, bsavidge@ssfusd.org Daina Lujan, dlujan@ssfusd.org

Full of Fun Camp (Special Needs Group) Herbert Rahm, hotjrco@aol.com

SSF Parks and Recreation Commission

Bill Lock, horse561@yahoo.com Ruth DeNardi, denardi@comcast.net

Callander Associates (CALA)

Brian Fletcher, bfletcher@callanderassociates.com Nate Ritchie, nritchie@callanderassociates.com Dania Castro, dcastro@callanderassociates.com

The purpose of the meeting was to give stakeholder groups an opportunity to provide feedback regarding amenities that they would like to see within Centennial Way Trail and Orange Memorial Park. The information collected will be considered during the preparation of master plan updates for the trail and park. A brief background of previous master planning efforts was presented along with current graphics illustrating opportunities and constraints. The following items were discussed and/or decided upon during the meeting.

BURLINGAME 1633 Bayshore Highway, Suite 133 Burlingame, CA 94010 650.375.1313 GOLD RIVER 12150 Tributary Point Drive, Suite 140 Gold River, CA 95670 916.985.4366

School District Comments

- 1. SSF High School and Los Cerritos Elementary School are both adjacent to the trail and neither school is currently utilizing the trail to its full potential.
 - a. Student use of the trail is limited since the schools are fenced off and direct connections are not currently provided.
 - b. Providing trail access to both schools may be beneficial to those who live locally within the neighborhood and do not drive to school.
 - c. If direct access was provided, gates would need to be implemented that restrict public access to school grounds.
- 2. Students commuting by bicycle to SSF High School might benefit from a better trail connection.
 - a. Bike parking could potentially be implemented nearby to encourage use.
- 3. The SSF High School track team could potentially use the trail for practice.
- 4. Fitness stations along the trail adjacent to SSF High School might be useful for PE classes and sport teams.
- 5. Safety at the Orange Avenue street crossing near Los Cerritos Elementary School could be improved.
 - a. Crosswalk markings are faded and should be repainted.
 - b. A walking audit had been completed for the Safe Routes to School program which may have additional recommendations.
- 6. A connection from the Los Cerritos Elementary School playground to the trail corridor could provide an opportunity for student activities such as nature walks or outdoor learning.
- 7. Community gardens adjacent to the schools might provide benefit, since there are few or no facilities within school grounds.
- 8. More trail lighting could improve student safety for those that use the trail early in the morning or after school events.

Full of Fun Camp Comments

- 9. Sensory play features and educational/interactive play elements could be assets for those with special needs.
- 10. Having a play structure with inclusive play and safety features is desirable.

City sent report to CALA

- 11. If frisbee golf is implemented along the trail, smaller putting courses may be more suitable due to space constraints.
- 12. Picnic areas and restroom interiors at the park are outdated and could benefit from being renovated.
- 13. One concern with adding a shared bike/scooter program is users leaving the bikes/scooters in unauthorized locations. This has been a problem in the past.

Parks and Recreation Commission Comments

- 14. Adding a public play structure to the trail could be a good addition.
- 15. Providing emergency call boxes might make trail users feel safer.
- 16. The trail crossing at Chestnut Avenue and Antoinette Lane is difficult and safety is a concern.
 - a. Improvements are currently underway and should be monitored for efficacy.
- 17. Screening trees or other physical barriers might protect the trail corridor from strong prevailing winds.
- 18. Joint use of the trail by bicyclists and pedestrians sometimes causes congestion and safety concerns.
 - a. Widening the dirt shoulder on both sides of the trail or widening the paved area could help alleviate congestion.
 - b. Cyclist education could also help, either through permanent signage or by periodically organizing pop-up stations with bicycle safety educational materials.

Next Steps

- 19. Meeting participants are encouraged to fill out the online surveys for each project and share the surveys with members of their group. Survey links are attached to the meeting summary.
- 20. Meeting participants can also provide feedback through the Agents of Discovery game using a smart phone. Instructions are attached to the meeting summary.
- 21. Stakeholders will be asked to provide more input as the master plans continue to develop.

Action / Due Date

Process and Next Steps

- 18. The outreach process has and will include other stakeholder groups and the larger community.
- 19. Stakeholders can fill out online surveys for both Orange Park and Centennial Way to provide further comments.
- 20. Stakeholders will be asked to provide more input as the master plans continue to develop.

The information above is CALA's understanding of items discussed and decisions reached during the meeting. CALA is proceeding with the project based on this understanding. If corrections are requested, a revised summary will be issued.

Submitted by:

Dathan Ritelii

Nate Ritchie CALA

cc: All attendees

Greg Mediati, City of South San Francisco, greg.mediati@ssf.net Adena Friedman, City of South San Francisco, adena.friedman@ssf.net Will McPhee, Overton Moore Properties (1477 Huntington), wmcphee@omprop.com Michael Johnson, Overton Moore Properties (1477 Huntington), mjohnson@omprop.com John Skerry, Kaiser Permanente, john.skerry@kp.org Makena Wong, County Flood and Sea Level Rise (OneShoreline), mwong@oneshoreline.org Len Materman, County Flood and Sea Level Rise (OneShoreline), len@oneshoreline.org Richard Mullane, Colma Creek Visioning Group, rmullane@hassellstudio.com Ann Mottola, San Bruno, amottola@sanbruno.ca.gov Danielle Brewer, San Bruno, dbrewer@sanbruno.ca.gov

Attachments: Outreach Event Flyer and Survey Link, July 2021, one page Outreach Graphic Exhibits, July 2021, three pages

www.callanderassociates.com



Recreate Educate Live+Work Connect Sustain

August 16, 2021

Meeting Summary

Centennial Way Trail & Orange Memorial Park Master Plan Update

RE: Stakeholder Meeting Date: August 12, 2021

Time: 5:30 – 7:00 pm

Attendees: City of South San Francisco (City)

Philip Vitale Jr., philip.vitale@ssf.net Sharon Ranals, sharon.ranals@ssf.net Greg Mediati, greg.mediati@ssf.net Erin O'Brien, erin.obrien@ssf.net Joshua Richardson, joshua.richardson@ssf.net Mike Mulkerrins, mike.mulkerrins@ssf.net Brian Noce, brian.noce@ssf.net Bill Stridbeck, bill.stridbeck@ssf.net Marcus Nava, marcus.nava@ssf.net Angela Duldulao, angela.duldulao@ssf.net

SSF Parks and Recreation Commission

Ruth DeNardi, denardi@comcast.net

BMX Bicyclists

Jaxon Lazzari, jillianpenna@yahoo.com

Aquatic Group

Khai Vu, tvurad@gmail.com Rosalind Stewart, rcstewart12@comcast.net

Skateboarders

Paul DeMartini (PDM), paul@mspminc.com Ryan Motzek, motzekryen@gmail.com Chris Kraft, christoferkraft@hotmail.com

Bocce Ball Group

Kay McGough, krmcgoo@comcast.net

Softball/Baseball Leagues

Juan Bustos, juanj.bustos@yahoo.com Woody Rael, wrael@sbhsi.com Jim Elder, ssfbaseball@comcast.net

BURLINGAME

1633 Bayshore Highway, Suite 133 Burlingame, CA 94010 650.375.1313 GOLD RIVER 12150 Tributary Point Drive, Suite 140 Gold River, CA 95670 916.985.4366

Callander Associates (CALA)

Brian Fletcher, bfletcher@callanderassociates.com Nate Ritchie, nritchie@callanderassociates.com Dania Castro, dcastro@callanderassociates.com

The purpose of the meeting was to give stakeholder groups an opportunity to provide feedback regarding amenities that they would like to see within Centennial Way Trail and Orange Memorial Park. The information collected will be considered during the preparation of master plan updates for the trail and park. A brief background of previous master planning efforts was presented along with current graphics illustrating opportunities and constraints. The following items were discussed and/or decided upon during the meeting.

Item

Action / Due Date

Softball/Baseball Leagues

- 1. After the synthetic turf fields at Orange Park are completed, the number of fields available to softball/baseball leagues throughout the city should meet current needs but may not accommodate future league growth.
 - a. This assumes continued use of school facilities for league play, not just city facilities.
- 2. There is some concern about the use of school facilities.
 - a. It can be more difficult for the city leagues to obtain access for practices and games at some school sites, particularly Parkway Heights field.
 - b. Maintenance of the school fields seems to be less consistent than city-maintained facilities. There are sometimes problems with irrigation scheduling.
- 3. There are concerns with allowing dogs to use baseball/softball fields and dog owners not cleaning up after their pets.
 - a. Consider prohibiting dogs on fields used for league play.
- 4. After the synthetic turf fields at Orange Park are completed, baseball and soccer will be competing for use of the same facility, so careful coordination between the leagues will be necessary.
- 5. There is some concern that city maintenance resources will be occupied maintaining the new synthetic turf fields at Orange Park and other natural turf facilities might not be maintained as well as they are today.
- 6. The new synthetic turf fields should be designed with multiple base path lengths (60' and 70'), so they can accommodate more than one age group.

BMX Bicyclists

- 7. A bike pump track within Orange Park could be beneficial, as there currently isn't a track locally.
 - a. A petition has been organized that shows support for a pump track facility within the city.
- 8. Good examples of BMX facilities include McLaren Bike Park in San Francisco, Santa Clara PAL.

Skateboarders

- 9. The existing skatepark within Orange Park doesn't match the desires of many users.
 - a. The existing asphalt pavement is rough and the modular metal ramps are not ideal for most skaters.
 - b. A mix of transition style skateboarding (ramps), bowls, and street style skateboarding elements would likely be more popular. Integrating the different styles is a more modern approach to building a skatepark.
- 10. Having skateable elements that feel inclusive within the overall park ("skate spaces") are more desirable than a fenced-off area.
 - a. Examples of skate spaces include Oculus Park in Burlingame and urban plazas in general.
 - b. Other good skatepark examples include designs by Spohn Ranch, skateparks in Barcelona Spain, and Mayfair Skatepark in San Jose.
- 11. A petition was organized that showed support for improving the current skatepark.
- 12. The Transition Project skate group conducted a survey of members that may provide insights on local skateboarder preferences.

PDM provided survey results

- 13. Providing skate features along Centennial Trail that are off the main path could be another alternative to a concentrated park.
 - a. It would be important for the skate spaces to have enough separation so they don't conflict with pedestrians and cyclists.

Aquatic Group

14. If a new pool building is constructed in Orange Park, the existing pool facility should remain open during construction because there is a high demand for its use and its consistent staff presence is an asset for park users.

- 15. If a new pool building is constructed, the existing building could be repurposed for another use, such as a gymnasium or community hall.
- 16. Any new pool should be larger than the existing pool to better accommodate the high usage.
 - a. Ideally there would be two pools, one to accommodate swim classes and older use groups and a separate pool for lap swimmers.
 - b. A pool facility with more capacity could allow local swim teams to use the pool for swim meets.

Bocce Ball Group

- 17. The current facility consists of four outdoor courts and two covered courts.
- 18. The current courts are fully utilized and should not be reduced or removed.
- 19. It can be difficult to schedule league use of the courts for play, practice, and tournaments because of the requirement to maintain the courts for public use during certain times.
 - a. It would be helpful if there was a mechanism for locking the courts during times when they are reserved for league use.
- 20. On the four uncovered courts, overhead shade at the end of the court where the ball is thrown would be beneficial to protect players from the sun during warm months.
- 21. The exiting bocce facility could benefit from a multi-use space adjacent to the courts that would allow for larger events to take place.

Next Steps

- 22. Meeting participants are encouraged to fill out the online surveys for each project and share the surveys with members of their group. Survey links are attached to the meeting summary.
- 23. Meeting participants can also provide feedback through the Agents of Discovery game using a smart phone. Instructions are attached to the meeting summary.
- 24. Stakeholders will be asked to provide more input as the master plans continue to develop.

Centennial Way Trail & Orange Memorial Park Master Plan Update RE: Stakeholder Meeting August 16, 2021

August 16, 2021 Page 5 of 5

The information above is CALA's understanding of items discussed and decisions reached during the meeting. CALA is proceeding with the project based on this understanding. If corrections are requested, a revised summary will be issued.

Submitted by:

Dathan Ritelii

Nate Ritchie CALA

cc: All attendees

Adena Friedman, City of South San Francisco, adena.friedman@ssf.net Patty Gomez, Soccer League, apatty_gomez@yahoo.com Brian Mansell, Soccer League, bmansell@smcfc.club Mike Pizzo, Soccer League, ssfsoccer@gmail.com Troy & Dana Hartman, Aquatic Group, tdhartman25@comcast.net Amanda Leigh, Pickleball Group, 4ssfpb@gmail.com Kurtis Wong, Pickleball Group, teemukoko@juno.com Mike Redondo, Tennis Group, Imsredondo@gmail.com Anthony Dizon-Barron, Tennis Group, akoni0923@gmail.com Stanley Chi, Tennis Group, stanleychi_2000@yahoo.com Alex Khoo, Tennis Group, akyawa1@yahoo.com Lily Oweyeung, Tennis Group, lilyowyeung@yahoo.com Devin Stenhouse, Outdoor Fitness Group, devin.stenhouse@ssf.net Joanne Calvert, Seniors Group, cortwin135@aol.com Jeannette Holt, Seniors Group, jeni94080@yahoo.com Chitra Dhingra, Seniors Group, chitra450@att.net Diane Zellmer, Seniors Group, dfzell@me.com Ron Malone, Seniors Group, rmpele2005@comcast.net Parker Holloway, Skateboarders, pjholloway@gmail.com

Attachments: Outreach Event Flyer and Survey Link, one page Agents of Discovery Game Flyer, one page Outreach Graphic Exhibits, August 2021, three pages

www.callanderassociates.com



Recreate Educate Live+Work Connect Sustain

August 24, 2021

Meeting Summary

Centennial Way Trail & Orange Memorial Park Master Plan Update

RE: City Staff Stakeholder Meeting

Date: August 19, 2021

Time: 10:00 - 11:00 am

Attendees: City of South San Francisco (City)

Greg Mediati, greg.mediati@ssf.net Philip Vitale, philip.vitale@ssf.net Angela Duldulao, angela.duldulao@ssf.net Brandon Cutajar, brandon.cutajar@ssf.net Kelli Jo Cullinan, kelli.cullinan@ssf.net Kari Jung, kari jung@ssf.net Zachary Kust, zachary.kust@ssf.net Catherine Misener, catherine.misener@ssf.net Kimberly Morrison, kimberly.morrison@ssf.net Laura Armanino, laura.armanino@ssf.net Mike Mulkerrins, mike.mulkerrins@ssf.net Brian Noce, brian.noce@ssf.net Erin O'Brien, erin.obrien@ssf.net Joshua Richardson, joshua.richardson@ssf.net Ercie Santos, ercie.santos@ssf.net Devin Stenhouse, devin.stenhouse@ssf.net Brian Crume, brian.crume@ssf.net

Callander Associates (CALA)

Zach Katz, zkatz@callanderassociates.com Nate Ritchie, nritchie@callanderassociates.com

The purpose of the meeting was to give City staff an opportunity to provide initial feedback for the Centennial Way Trail and Orange Memorial Park master plans. The following items were discussed and/or decided upon during the meeting.

Item

Centennial Trail Comments

- 1. The annual Fun Run could potentially utilize the trail or another similar running event could be programmed on the trail.
- 2. If the trail had more access points it might better serve as an alternative mode of transportation to events at Orange Park and could be promoted as such.

BURLINGAME 1633 Bayshore Highway, Suite 133 Burlingame, CA 94010 650.375.1313 **GOLD RIVER** 12150 Tributary Point Drive, Suite 140 Gold River, CA 95670 916.985.4366

- 3. A small (U8) soccer field off of the trail could reduce demand on the new multi-use synthetic turf field at Orange Park if it had associated parking.
- 4. Interactive art elements along the trail such as outdoor musical instruments could create opportunities for public performances.
- 5. Story walks for children could be held along the trail if there were small gathering areas.
- 6. More access points along the trail should accompany amenities that are added.
- 7. Exercise equipment along the trail could accommodate walking or agility training classes.
 - a. Equipment should be adaptable for use by seniors and those of all abilities.
 - b. Classes could travel between different exercise stations and also educate users on how to use the equipment properly.
 - c. Sunset Blvd in San Francisco is an example of dispersed exercise stations.

Orange Park Comments

- 8. Picnic areas and shelters get high use so they should not be removed.
- 9. The Pickleball community would like to see permanent courts.
- 10. Artist studios could be adapted to host artist in residence, gallery showings, or community working rooms (for example a wood shop with tools that can be used by the public once they have been through training classes).
 - a. Studios could be open to special needs groups during specific times.
- 11. Unprogrammed field space is important for unstructured play.
- 12. Community gardens could become a valuable asset as more apartment housing is developed.
- 13. When programming the Mazzanti property, consider how it would interact with the Calwater property if it becomes available in the future.
- 14. Currently the Mazzanti property is used to hold landscape materials. Adding material bays for compost, infield fines, wood chips, etc. is desired.
- 15. A plant nursery space might be an asset for the city and could host a volunteer program.
- 16. The potential park expansion area on the south side of Colma Creek shown on the Opportunities & Constraints Plan is not currently reserved for any specific type of use.
- 17. An outdoor theater could be incorporated with the artist studios for performing arts.
- 18. A garage or satellite corp. yard to store City maintenance equipment and trucks would be helpful since the need for equipment storage is expected to increase and the artist studios are currently used for storage.

- 19. Childcare, sports, the historical society and other groups currently store supplies in the artist studios and will need another building for storage if the studios are redeveloped.
- 20. It was discussed to potentially shrink the main parking lot, but its current size and location is likely well utilized as is and shouldn't be changed.
 - a. The parking lot could be beautified by adding larger canopy trees or other landscape.
- 21. Access across the Calwater property could improve circulation throughout the park, either from Commercial Avenue through the community garden or from Chestnut Avenue along Colma Creek.
- 22. A bridge across Colma Creek connecting the two potential expansion areas could be helpful.

Outreach Suggestions

- 23. Good locations to collect user feedback include the pool building at Orange Park, Fernekes Building, Magnolia Center, and City Hall.
- 24. In addition to distributing surveys, preliminary design alternatives could be displayed at locations throughout the city to collect feedback.
- 25. More engagement with Kaiser might be useful to find out what amenities hospital staff would like to see.
- 26. Provide an announcement in the next senior newsletter about upcoming meetings.

Next Steps

- 27. Online surveys are available for staff to complete. Survey links are provided below:
 - a. Orange Park: https://www.surveymonkey.com/r/OrangeMemorialParkStaff
 - b. Centennial Trail: <u>https://www.surveymonkey.com/r/CentennialWayTrailStaff</u>
- 28. Staff can suggest events and locations that could be used for further public outreach. Suggestions for additional stakeholder groups are also welcome.

The information above is CALA's understanding of items discussed and decisions reached during the meeting. CALA is proceeding with the project based on this understanding. If corrections are requested, a revised summary will be issued.

Submitted by:

Datuan Riteliii

Nate Ritchie CALA

cc: All attendees

Attachments: Outreach Graphic Exhibits, August 2021, three pages



October 26, 2021

Meeting Summary

Centennial Way Trail & Orange Memorial Park Master Plan Update

RE: Stakeholder Meeting #5

Date: October 14, 2021 Time: 3:00 – 4:30 pm

Attendees: City of South San Francisco (City)

Philip Vitale, philip.vitale@ssf.net Sharon Ranals, sharon.ranals@ssf.net Erin O'Brien, erin.obrien@ssf.net Greg Mediati, greg.mediati@ssf.net Adenda Friedman, adena.friedman@ssf.net Nell Selander, nell.selander@ssf.net

Calwater

Ross Moilan, rmoilan@calwater.com Mike Utz, mutz@calwater.com

L37 (1051 Mission) Brian Baker, brian@l37partners.com

Overton Moore Properties (1477 Huntington)

Will McPhee, wmcphee@omprop.com

San Mateo County Flood and Sea Level Rise District

Makena Wong, mwong@oneshoreline.org

Colma Creek Visioning Group

Richard Mullane, rmullane@hassellstudio.com

BART

Paul Voix, pvoix@bart.gov

Callander Associates (CALA)

Brian Fletcher, bfletcher@callanderassociates.com Zach Katz, zkatz@callanderassociates.com Dania Castro, dcastro@callanderassociates.com

The purpose of the meeting was to give stakeholders an opportunity to provide initial feedback for the Centennial Way Trail and Orange Memorial Park master plan alternatives. The following items were discussed and/or decided upon during the meeting.

BURLINGAME

1633 Bayshore Highway, Suite 133 Burlingame, CA 94010 650.375.1313 GOLD RIVER 12150 Tributary Point Drive, Suite 140 Gold River, CA 95670 916.985.4366

CENTENNIAL WAY TRAIL

1. Providing tree canopies wherever possible along the trail is highly encouraged.

Opportunity Area #1

- 2. Connectivity/access points from residential buildings to the trail should be considered. Alternative #1 proposes a better connection from the property to the trail.
- 3. Developer for 1477 Huntington suggested that parking would make sense in this area. Parking in this location will continue to be studied as there are space constraints. While not shown in either alternative, parking was discussed closer to West Orange. Parking would require coordination and approval from the PUC.
- 4. Developer for 1477 Huntington liked both alternatives, however Alternative #1 was preferred most.

Opportunity Area #3

- 5. Makena Wong suggests looking at opportunities to soften the edges of Colma Creek without compromising the flood protection. Additional studies would be required.
- 6. Opportunity Area #3 has some space to soften the edges of the creek along the entire span.
 - a. This span of the creek is a low flow area and with the trail at a much higher elevation than the creek.
 - b. Any accessibility into the creek would most likely eat into park space.
 - c. Terracing the creek would have to be considered to provide access to the creek. Opportunities to integrate terracing into a park element such as an amphitheater could be considered.
 - d. Meandering the trail would provide opportunities to soften the edge of the creek.
- 7. The developer of L37 noted that during their outreach, dog runs were highly desired, but could not be placed on the L37 development site, so a dog run nearby would be valuable.

ORANGE MEMORIAL PARK

- 8. The idea of detention of Colma Creek flows in the park was a point of contention during previous community outreach efforts. Richard Mullane suggested that the bike pump track & skate park location was a great opportunity for detention.
- 9. Cisterns that are currently being placed underneath new ballfields are focused for water quality and not flood mitigation.
- 10. Calwater doesn't have concern with using their land for flood mitigation as long as it does not impact their water quality or existing water wells. More studies and approvals would be required to move forward in this direction.
- 11. Calwater doesn't see a problem with providing an asphalt trail along the existing maintenance road to provide park access from Chestnut Ave. Only concern they have is if a physical structure was built that would prohibit them from accessing their underground tanks for maintenance
- 12. Calwater recommends providing a written request for intended park improvements. This will help facilitate communication between the City and Calwater.
- 13. Calwater isn't aware of any future development plans on their property.
- 14. Makena Wong and Richard Mullane preferred Alternative #1
- 15. The connection from the trail on North Canal St to the park is currently difficult. Consider looking at improving the connection across Orange Ave.

Process and Next Steps

16. Stakeholders will be asked to provide more input as the master plans continue to develop.

The information above is CALA's understanding of items discussed and decisions reached during the meeting. CALA is proceeding with the project based on this understanding. If corrections are requested, a revised summary will be issued.

Submitted by:

Bach Katz

Zach Katz CALA

cc: All attendees

Devin Stenhouse, City of South San Francisco, devin.stenhouse@ssf.net Jacob Gilchrist, City of South San Francisco, jacob.gilchrist@ssf.net Barbara Butler, barbara@barbarabutler.com Elaine Breeze (EB), Summerhill Apartment Communities, ebreeze@shapartments.com Rob Seeley, Cal Water rseeley@calwater.com Sabrina Alonso, PMA/Lane Partners, sabrinaa@pmainc.com Glen Ceridono, SyRes Properties, gceridono@syresproperties.com Angelika Abellana, Town of Colma, aabellana@colma.ca.gov Michael Johnson, Overton Moore Properties (1477 Huntington), mjohnson@omprop.com John Skerry, Kaiser Permanente, john.skerry@kp.org Len Materman, County Flood and Sea Level Rise (OneShoreline), len@oneshoreline.org Ann Mottola, San Bruno, amottola@sanbruno.ca.gov

Attachments: Survey Link, one page Presentation materials, 27 pages



www.callanderassociates.com

Recreate Educate Live+Work Connect Sustain

October 29, 2021

Meeting Summary

Centennial Way Trail & Orange Memorial Park Master Plan Update

RE: Stakeholder Meeting

Date: October 20, 2021

Time: 5:30 – 7:00 pm

Attendees: City of South San Francisco (City)

Philip Vitale, philip.vitale@ssf.net Sharon Ranals, sharon.ranals@ssf.net Greg Mediati, greg.mediati@ssf.net Erin O'Brien, erin.obrien@ssf.net Joshua Richardson, joshua.richardson@ssf.net Mike Mulkerrins, mike.mulkerrins@ssf.net Angela Duldulao, angela.duldulao@ssf.net

South San Francisco Unified School District

Bill Savidge, bsavidge@ssfusd.org Daina Lujan, dlujan@ssfusd.org Wazi Chowdhurry, wchowdhurry@ssfusd.org

Callander Associates (CALA)

Brian Fletcher, bfletcher@callanderassociates.com Zach Katz, zkatz@callanderassociates.com

The purpose of the meeting was to give stakeholders an opportunity to provide initial feedback for the Centennial Way Trail and Orange Memorial Park master plan alternatives. The following items were discussed and/or decided upon during the meeting.

Item

Action / Due Date

School District Comments

- 1. Providing more nature into the centennial trail corridor would be beneficial to the schools
- 2. The outdoor classroom is very appealing and exciting.
- 3. The access shown to the tennis courts would provide a good bike connection to the school.

BURLINGAME 1633 Bayshore Highway, Suite 133 Burlingame, CA 94010 650.375.1313 GOLD RIVER 12150 Tributary Point Drive, Suite 140 Gold River, CA 95670 916.985.4366

ltem		Action / Due Date
4.	The connection at the end of the football stadium is a is harder to get to for students. This connection could benefit from bike parking which the school would be in charge of providing within the grounds to encourage use.	
5.	The district is currently updating their master plan with a focus on school security.	
	a. The district and City along with their respective design teams should have a meeting to confirm access to school sites and discuss the district's goals and the City's development goals.	District to set up a meeting between City and District
6.	Community gardens adjacent to the schools would be of interest to the school district.	
7	More trail lighting could improve student safety for those that	

7. More trail lighting could improve student safety for those that use the trail early in the morning or after school events.

Process and Next Steps

Meeting participants are encouraged to fill out the online surveys for each project and share the surveys with members of their group. Survey links are attached to the meeting summary. Stakeholders will be asked to provide more input as the master plans continue to develop.

The information above is CALA's understanding of items discussed and decisions reached during the meeting. CALA is proceeding with the project based on this understanding. If corrections are requested, a revised summary will be issued.

Submitted by:

Bach Katz

Zach Katz CALA

cc: All attendees

Adena Friedman, adena.friedman@ssf.net Shawnterra Moore, smoore@ssfusd.org David Hartman, dhartman@theclubs.org Nadia Rodriguez, riley_nadia@yahoo.com Alex Kolcek, lordoftheisles56@aol.com Henryk De-Rewenda, henrykpan@earthlink.net Ethan Mizzi, ethanjmizzi@gmail.com Edith Arias, ariasedith70@gmail.com Dora Alvarez, creamcheesetaco@sbcglobal.net Elvira Valencia, elvivalencia92@yahoo.com Martha Guzman, mamamarta77@yahoo.com Centennial Way Trail & Orange Memorial Park Master Plan Update RE: Stakeholder Meeting October 29, 2021 Page 3 of 3

Petra Lopez, petralopez@icloud.com Andy Montenegro, andrewmontenegro1994@gmail.com Norma Hernandez, nhernandez@abilitypath.org Christopher Espiritu, christopher.espiritu@ssf.net Marie Patea, marie.patea@ssf.net Kelli Jo Cullinan, kelli.cullinan@ssf.net Herbert Rahm, hotjrco@aol.com Bill Lock, horse561@yahoo.com Ruth DeNardi, denardi@comcast.net

Attachments: Survey Link, one page Meeting Presentation, 20 pages



www.callanderassociates.com

October 29, 2021

Meeting Summary

Centennial Way Trail & Orange Memorial Park Master Plan Update

RE: Stakeholder Meeting

Date: October 21, 2021

Time: 5:30 – 7:00 pm

Attendees: City of South San Francisco (City)

Philip Vitale Jr., philip.vitale@ssf.net Sharon Ranals, sharon.ranals@ssf.net Greg Mediati, greg.mediati@ssf.net Erin O'Brien, erin.obrien@ssf.net Joshua Richardson, joshua.richardson@ssf.net Mike Mulkerrins, mike.mulkerrins@ssf.net Bill Stridbeck, bill.stridbeck@ssf.net

Aquatic Group

Khai Vu, tvurad@gmail.com Rosalind Stewart, rcstewart12@comcast.net

Skateboarders

Mike Manidis, mike@atlasskateboarding.com Ryan Motzek, motzekryen@gmail.com Derick Stevenson, Derik.Stevenson@ssf.net Patrick Beaudouin

Softball/Baseball Leagues

Juan Bustos, juanj.bustos@yahoo.com Woody Rael, wrael@sbhsi.com

Soccer

Brian Mansell, bmansell@smcfc.club Patty Gomez, apatty_gomez@yahoo.com

Pickleball

Armando Leigh, 4ssfpb@gmail.com Kurtis Wong, teemukoko@juno.com

Callander Associates (CALA)

Brian Fletcher, bfletcher@callanderassociates.com Zach Katz, zkatz@callanderassociates.com

BURLINGAME

1633 Bayshore Highway, Suite 133 Burlingame, CA 94010 650.375.1313 GOLD RIVER 12150 Tributary Point Drive, Suite 140 Gold River, CA 95670 916.985.4366

The purpose of the meeting was to give stakeholders an opportunity to provide initial feedback for the Centennial Way Trail and Orange Memorial Park master plan alternatives. The following items were discussed and/or decided upon during the meeting.

Item

Action / Due Date

General

1. Stakeholders like the diversity of amenities proposed and appreciate that they serve users of all generations and ages.

Pickleball Group

- Thinks it would be good to have each Centennial trail opportunity area be themed such as "Health and Wellness", "Science and Tech", etc.
- 3. Crossing Chestnut from the trail is currently difficult. The City confirmed upgrades to the crossing are currently under construction.
- 4. Pickleball has seen a large growth of users (multigenerational) over the past 5-10 years.
- 5. Appreciate incorporating dedicated pickleball courts into the OMP design but 2-3 courts are probably not enough for the expected users.
- 6. Consider providing at a minimum 6 courts which is how many courts Leo Ryan Park in Foster City currently has.

Skateboarder Group

- 7. The stakeholder groups likes and appreciate all of the proposed skateparks and skate spaces, although the concept having skateable elements that feel inclusive within the overall park and Centennial Trail ("skate spaces") are more desirable than a fenced-off area.
 - a. The current trend is moving away from larger skate parks to permanent simplistic skate spaces that mimic urban/street infrastructure that skateboarders generally gravitate towards.
- 8. The idea of blending in permanent multi-purpose skate space elements into the landscape/design of the park or trail is very desirable.
- 9. Lighting at any new skate feature is desired and encouraged.

Aquatic Group

10. The City encouraged group to attend the special city council session regarding the OMP pool on Tuesday, the 26th.

City to provide details to aquatics group.

Action / Due Date

11. Likes the idea of a community garden and greenhouse and encourages providing raised beds in the garden.

Soccer Group

- 12. The preferred OMP alternative is #2.
- 13. Having more fields will alleviate scheduling conflicts of the multi-purposes fields under construction.
- 14. It's preferred that all new fields are lit since there is not much daylight time for practice after normal work hours.
- 15. Group is in support of skateparks around the City for youth.

Next Steps

- 16. Meeting participants are encouraged to fill out the online surveys for each project and share the surveys with members of their group. Survey links are attached to the meeting summary.
- 17. Stakeholders will be asked to provide more input as the master plans continue to develop.

The information above is CALA's understanding of items discussed and decisions reached during the meeting. CALA is proceeding with the project based on this understanding. If corrections are requested, a revised summary will be issued.

Submitted by:

Bach Katz

Zach Katz CALA

cc: All attendees Adena Friedman, adena.friedman@ssf.net Marcus Nava, marcus.nava@ssf.net Brian Noce, brian.noce@ssf.net Ruth DeNardi, denardi@comcast.net Jaxon Lazzari, jillianpenna@yahoo.com Chris Kraft, christoferkraft@hotmail.com Kay McGough, krmcgoo@comcast.net Mike Pizzo, ssfsoccer@gmail.com Jim Elder, ssfbaseball@comcast.net Troy & Dana Hartman, tdhartman25@comcast.net Amanda Leigh, 4ssfpb@gmail.com Mike Redondo, Imsredondo@gmail.com Anthony Dizon-Barron, akoni0923@gmail.com Centennial Way Trail & Orange Memorial Park Master Plan Update RE: Stakeholder Meeting October 29, 2021 Page 4 of 4

Stanley Chi, stanleychi_2000@yahoo.com Alex Khoo, akyawa1@yahoo.com Lily Oweyeung, lilyowyeung@yahoo.com Joanne Calvert, cortwin135@aol.com Jeannette Holt, jeni94080@yahoo.com Chitra Dhingra, chitra450@att.net Diane Zellmer, dfzell@me.com Ron Malone, rmpele2005@comcast.net Parker Holloway, pjholloway@gmail.com

Attachments: Survey Link, one page Meeting Presentation, 20 pages



October 20, 2021

Meeting Summary

Centennial Way Trail & Orange Memorial Park Master Plan Update

RE: City Staff Stakeholder Meeting

Date: October 20, 2021

Time: 10:00 - 11:00 am

Attendees: City of South San Francisco (City)

Greg Mediati, greg.mediati@ssf.net Philip Vitale, philip.vitale@ssf.net Angela Duldulao, angela.duldulao@ssf.net Brandon Cutajar, brandon.cutajar@ssf.net Kelli Jo Cullinan, kelli.cullinan@ssf.net Kari Jung, kari jung@ssf.net Zachary Kust, zachary.kust@ssf.net Catherine Misener, catherine.misener@ssf.net Kimberly Morrison, kimberly.morrison@ssf.net Laura Armanino, laura.armanino@ssf.net Mike Mulkerrins, mike.mulkerrins@ssf.net Brian Noce, brian.noce@ssf.net Erin O'Brien, erin.obrien@ssf.net Joshua Richardson, joshua.richardson@ssf.net Ercie Santos, ercie.santos@ssf.net Devin Stenhouse, devin.stenhouse@ssf.net Brian Crume, brian.crume@ssf.net Veronica Ortiz, veronica.ortiz@ssf.net Sharon Ranals, sharon.Ranals@ssf.net

Callander Associates (CALA)

Zach Katz, zkatz@callanderassociates.com Brian Fletcher, bfletcher@callanderassociates.com

The purpose of the meeting was to give City staff an opportunity to provide initial feedback for the Centennial Way Trail and Orange Memorial Park master plan alternatives. The following items were discussed and/or decided upon during the meeting.

Item

Centennial Trail Comments

1. Make sure that trail elements are accessible to all ages and abilities, i.e. Fitness equipment similar to Sunset Blvd and elevated community garden plots.

BURLINGAME

1633 Bayshore Highway, Suite 133 Burlingame, CA 94010 650.375.1313 GOLD RIVER 12150 Tributary Point Drive, Suite 140 Gold River, CA 95670 916.985.4366

Item

- 2. The City is exploring bringing recycled water down to Centennial Trail.
- 3. It's difficult to maneuver maintenance trucks on the trail. Consider locating trash enclosures/trash receptacles in close proximity to the trail for ease of maintenance.
- 4. The City would like to run the alternatives by the fire department to confirm what type of access and if a turnaround is required.
- 5. Alternative #1 for opportunity area 2 is the preference for high school and City classes.
- 6. Consider interchangeable interpretive/educational signage along the entire span of the trail for educational purposes.
- 7. There have been discussions about continuing Sequoia lane through the trail and across the creek. Consider adjusting the location of the community garden and other potential amenities east so they don't get displaced by Sequoia Lane.
- 8. Restroom locations should be considered as more amenities are being implemented. Ideally there are restroom every ½ a mile for users.
- 9. Opportunity area #3 feels more open and potentially has more eyes on it. Consider locating the skatepark and pump track in this area if space permits.
- 10. There are graffiti issues closer to San Bruno Station. Consider adding cameras and providing more connections to allow for more access to the site.
- 11. The City is contemplating if a bikeshare/scooter program would be beneficial along the trail.
- 12. Consider showing the PG&E easement on the plans.

Orange Park Comments

- 13. Childcare services require storage space. The City is currently looking into storage for childcare services at the Orange Park Library as the primary location
- 14. Picnic areas and shelters get high use so they should not be removed.
- 15. It's preferred to keep any maintenance facility separate from public spaces/amenities.
- 16. Picnic areas are generally fully booked. Look at adding more picnic areas where space allows.
- 17. The market/event walk is a flexible space and can utilized for picnic area.
- 18. Consider showing U-9 soccer field striping on the un-programmed turf area. This area will most likely be utilized for soccer.
- 19. Cultural arts prefers alternative #1 and would like to see the artist studio remain. There currently is demand for the artist studios.

Item

- 20. The currently proposed alternatives are preliminary. Amenities and locations can be mixed and matched depending on the outreach data received throughout the process.
- 21. A further discussion item is the possibility of using a portion of the Cal Water property connecting the community garden to the Mazzanti property.

Next Steps

22. Meeting participants are encouraged to fill out the online surveys for each project and share the surveys with members of their group. Survey links are attached to the meeting summary. Stakeholders will be asked to provide more input as the master plans continue to develop.

The information above is CALA's understanding of items discussed and decisions reached during the meeting. CALA is proceeding with the project based on this understanding. If corrections are requested, a revised summary will be issued.

Submitted by:

Bach Katz

Zach Katz CALA

cc: All attendees

Attachments: Survey Link, one page

APPENDIX B

Survey Results Summaries

www.callanderassociates.com



September 3, 2021 Round 1 Public Outreach Data Summary

Orange Memorial Park Master Plan Update

Number of survey responses

• Public responses = 320, City staff responses = 2

Most popular amenities based on sticker votes

- 1. Colma Creek restoration
- 2. New indoor pool
- 3. Outdoor theatre
- 4. Farmer's market shelter
- 5. All abilities play area
- 6. Community garden
- 7. Natural play features
- 8. Fitness station
- 9. Unprogrammed turf areas
- 10. Additional picnic areas

Most popular amenities based on survey results

- 1. Farmer's market shelter
- 2. Skate park
- 3. Outdoor theatre
- 4. New indoor pool
- 5. Colma Creek restoration
- 6. Fitness station
- 7. All abilities play area
- 8. Natural play features
- 9. Community garden
- 10. Additional picnic areas

Most popular amenities and improvements based on hand written notes during events

- New pool
- All abilities playground
- More events
- Art studio
- Upgrade site furnishings

GOLD RIVER 12150 Tributary Point Drive, Suite 14 Gold River, CA 95670 916.985.4366 SAN JOSE 2025 Gateway Place, Suite 285 San Jose, CA 95110 408.275.0565

Recreate Educate Live+Work Connect Sustain

Summary of survey results

- Most people live a 10-20 minute walk away from the park while the second most people live less than a 10 minute walk
- Roughly 40% of people visit OMP once a week. Roughly 25% of people visit the park once a month and roughly 20% of people visit once a day.
- What people like most about park: Skatepark, playground, pool building, picnic/bbq areas, sport fields and walkways
- How the park can be improved: Skatepark, basketball courts, picnic area, swimming pool, maintenance, signage, playground, all abilities playground
- Events people would like at the park: Music/concerts, skateboarding events, movies, Day at the Park,





Recreate Educate Live+Work Connect Sustain

November 15, 2021 Round 2 Public Outreach Data Summary Orange Memorial Park Master Plan Update

Orange Memorial Park Master Plan Update

Number of Survey Responses = 51

Demographics

- Roughly 70% of responders have not attended previous meetings related to the master planning process.
- 40% of responders live more than a 20 minutes' walk away from the park, 30% live 10-20 minutes away, and 26% live less than 10 minutes away.
- 32% visit the park once a month, 38% visit once a week, 22% visit once a day, and 8% visit once a year.

General Comments

- The addition of restrooms was suggested.
- Design the park to be inclusive for all ages.

Area A

- The skate park and pump track are preferred because they provide more diverse recreation options in the park. It was suggested that there are already enough fields in the park.
- The skatepark and pump track area should have shade.
- Although not the preferred option, multi-purpose fields are desired.
- Picnic spaces are desired.

Area B

- The most popular amenities are the restoration of Colma Creek, the market/event walk, and the fitness court.
- The outdoor theatre is appealing to community members.
- More pickleball courts was suggested.

Uses That Could Happen at Either Site

- There is significant interest in having a bike pump track and skate park. However, there is not a strong preference for where those uses are located (either at Orange Park or along Centennial Trail).
- There is a strong preference for locating soccer fields at Orange Park instead of Centennial Trail. Most people responded that if a soccer field was constructed along Centennial Trail at Opportunity Area 1, they would either need to park nearby or else they wouldn't know how to access it.

APPENDIX C

Design Alternatives

INSPIRATION IMAGERY





CENTRAL GATHERING NODES / PLAZAS



SHADE SHELTER / OUTDOOR THEATER ALL ABILITIES PLAYGROUND







SKATE PARK

8

10

PRELIMINARY MASTER PLAN ALTERNATIVE







PICKLEBALL COURTS







UNPROGRAMMED TURF AREAS



OUTDOOR LEARNING



NATURAL PLAY



SWIM CENTER



INSPIRATION IMAGERY





CENTRAL GATHERING NODES / PLAZAS



SHADE SHELTER / OUTDOOR THEATER ALL ABILITIES PLAYGROUND







YOUTH BASEBALL

8

PRELIMINARY MASTER PLAN ALTERNATIVE 2







PICKLEBALL COURTS



ADDITIONAL PICNIC AREAS



UNPROGRAMMED TURF AREAS



FITNESS COURT





PUBLIC ART



SWIM CENTER



COMMUNITY GARDEN



APPENDIX D

Preferred Concept Plan



ORANGE MEMORIAL PARK MASTER PLAN

(N)VETERAN'S MEMORIAL

- (N)SWIM CENTER

PERSPECTIVE OF SHADE SHELTER, REFER TO FIGURE 10 ON PAGE 23

(N)SHADE SHELTER/ OUTDOOR THEATER

(N)UNPROGRAMMED TURF AREA

(E)RECREATION BUILDING

MARKET/EVENT WALK ELEVATION, REFER TO FIGURE 13 ON PAGE 28

(N)ENTRY PLAZA, TYP.

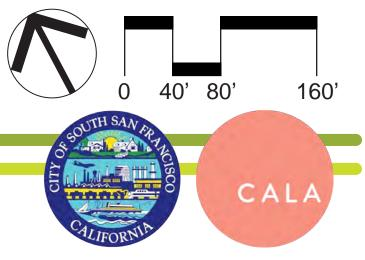
(E)BASKETBALL COURTS & RESTROOM

(N)CENTRAL GATHERING NODE / PLAZA

(N)COLMA CREEK RESTORATION

CONCEPTUAL PERSPECTIVE OF COLMA CREEK RESTORATION, REFER TO FIGURE 12 ON PAGE 26

- CONCESSION STAND/ RESTROOM



APPENDIX E

Cost Estimates

Estimate of Probable Construction Costs Orange Memorial Park Final Master Pla ea 1

	red for the South San Francisco					Orange Memorial Park Final Master Plan - Area 1
						prepared on: 2/09/2023 prepared by: DC checked by: BF & ZK
Item #	Description	Qty	Unit	Cost	Item Total	Subtotal
Α.	Estimated Cost for Swim Center (Provided by City)	Allow	LS	\$49,000,000.00	\$49,000,000.	
В.	Veteran's Memorial	Allow	LS	\$ 510,110.00	\$ 510,110.00	
C.	TOTAL ESTIMATED PROJECT COST - AREA 1					\$ 49,510,110.00

Based on drawing titled "Preferred Concept Plan", dated "February 2023"

The above items, amounts, quantities, and related information are based on Callander Associates' judgment at this level document preparation and is offered only as reference data. Callander Associates Landscape Architecture, Inc. has no control over construction costs and related factors affecting costs, and advises the client that significant variation may occure between this estimate of probable construction costs and actual construction prices.

Estimate of Probable Construction Costs Orange Memorial Park Final Master Plan - Area 2

prepared on: 2/09/2023 prepared by: DC

ltem #	Description	Qty	Unit	1	Cost	1	Item Total	Subtotal
A.	Project Start-up							
	Bonding and mobilization	ALLOW	8%	\$	572,097.42	\$	572,097.42	
	Construction staking	ALLOW	LS	\$	35,000.00	\$	35,000.00	
	Temporary fencing	ALLOW	LS	\$	20,000.00	\$	20,000.00	
	Traffic control	ALLOW	LS	\$	25,000.00	\$	25,000.00	
4.		ALLOW	LJ	φ	23,000.00	φ	23,000.00	\$ 652,100.00
B.	Demolition							↓ 002,100.00
1.	Clear and grub	37,055	SF	\$	1.00	\$	37,055.00	
		ALLOW	LS	\$	30,000.00	\$	30,000.00	
3.	Asphalt and base rock removal	19,230	SF	\$	3.00	\$	57,690.00	
5.	Chainlink fence and gate removal	525	LF	\$	8.00	\$	4,200.00	
6.	4' Ornamental metal fence removal	150	LF	\$	20.00	\$	3,000.00	
7.	Concrete and base rock removal	17,940	SF	\$	5.00	\$	89,700.00	
8.	Natural turf removal	122,990	SF	\$	0.35	\$	43,046.50	
9.	Play structure removal	ALLOW	LS	\$	25,000.00	\$	25,000.00	
10.	Rubber surfacing removal	12,325	SF	\$	1.00	\$	12,325.00	
11.		190	LF	\$	50.00	\$	9,500.00	
12.	Irrigation equipment removal	ALLOW	LS	\$	20,000.00	\$	20,000.00	
13.	Miscellaneous demolition	ALLOW	LS	\$	25,000.00	\$	25,000.00	
								\$ 356,520.00
C.	Earthwork and Grading							
1.	Rough grading, 6" avg. depth	4,090	CY	\$	80.00	\$	327,200.00	
2.	Play area mounding, 10' avg. depth	4,500	CY	\$	80.00	\$	360,000.00	
	Storm water pollution prevention	ALLOW	LS	\$	50,000.00	\$	50,000.00	
		ALLOW	LS	\$	250,000.00	\$	250,000.00	
5.	Biotreatment areas (4% of impervious pavement)	4,955	SF	\$	45.00	\$	222,975.00	
6.	Adjust utilities to grade	ALLOW	LS	\$	20,000.00	\$	20,000.00	
								\$ 1,230,180.00
D.	Site Construction							
1.	Asphalt pavement	6,275	SF	\$	8.00	\$	50,200.00	
2.	Parking lot striping	ALLOW	LS	\$	50,000.00	\$	50,000.00	
3.	Parking lot slurry seal	53,115	SF	\$	1.00	\$	53,115.00	
	Play area curb	1,905	LF	\$	70.00	\$	133,350.00	
5.	Concrete curb and gutter	1,370	LF	\$	70.00	\$	95,900.00	
6.	Concrete pavement	51,125	SF	\$	16.00	\$	818,000.00	
7.	Accent concrete pavement	4,600	SF	\$	24.00	\$	110,400.00	
	Decomposed granite pavement	8,760	SF	\$	10.00	\$	87,600.00	
	Concrete seatwall	425	LF	\$	350.00	\$	148,750.00	
	Pickle ball chainlink fence, 10' height	905	LF	\$	140.00	\$	126,700.00	
	3	6	EA	\$	3,000.00	\$	18,000.00	
	Large shade structure	1	EA	\$	150,000.00	\$	150,000.00	

Estimate of Probable Construction Costs Orange Memorial Park Final Master Plan - Area 2

prepared for the City of South San Francisco

prepared on: 2/09/2023

prepared by: DC checked by: BF & ZK

Item #	Description	Qty	Unit	-	Cost	1	Item Total		Subtotal
12	Market walk shade structure	7	EA	\$	30,000.00	\$	210,000.00		
	Basketball court resurfacing	2	EA	⊅ \$	15,000.00	⊅ \$	30,000.00		
	Small shade structure	1	EA	⊅ \$	50,000.00	♪ \$	50,000.00		
	Tot lot play equipment	1	EA	\$	250,000.00	⇒ \$	250,000.00		
	Youth play equipment	1	EA	\$	600,000.00	\$	600,000.00		
	Pickle ball courts	6	EA	\$	50,000.00	.⊅ \$	300,000.00		
	Rubber surfacing	29,300	SF	\$	35.00	.⊅ \$	1,025,500.00		
19.		29,300	SF	Þ	35.00	¢	1,025,500.00	\$	4,307,520.00
E.	Site Furnishings							+	1,007,020100
1.	Picnic table	18	EA	\$	1,600.00	\$	28,800.00		
2.	Trash receptacle	9	EA	\$	1,000.00	\$	9,000.00		
	Drinking fountain	2	EA	\$	5,000.00	\$	10,000.00		
	Bicycle rack	15	EA	\$	1,000.00	\$	15,000.00		
	Barbecue	2	EA	\$	750.00	\$	1,500.00		
6.	Wayfinding/park rules signage	5	EA	\$	2,500.00	\$	12,500.00		
7.	Area sign	6	EA	\$	4,000.00	\$	24,000.00		
	Bench	17	EA	\$	1,100.00	\$	18,700.00		
9.	Mutt mitt dispenser	3	EA	\$	650.00	\$	1,950.00		
10.	Permanent Bollard	7	EA	\$	600.00	\$	4,200.00		
11.	Removable bollard	3	EA	\$	900.00	\$	2,700.00		
12.	Youth soccer goal	4	EA	\$	2,500.00	\$	10,000.00		
								\$	138,350.00
F.	Irrigation								
1.	Backflow preventer	2	EA	\$	8,000.00	\$	16,000.00		
2.	Water meter	1	EA	\$	10,000.00	\$	10,000.00		
3.	Point of connection - water	2	EA	\$	2,500.00	\$	5,000.00		
4.	Electrical point of connection	2	EA	\$	5,000.00	\$	10,000.00		
5.	Controller assembly	2	EA	\$	12,000.00	\$	24,000.00		
6.	Mainline piping including, gate valve, quick	1,585	LF	\$	20.00	\$	31,700.00		
	coupling, master valve and flow sensor								
7.	Irrigation system, shrub and groundcover	34,235	SF	\$	3.00	\$	102,705.00		
	areas (including remote control valves)								
8.	Irrigation system, tree bubblers	186	EA	\$	100.00	\$	18,600.00		
9.	Irrigation system , turf areas (including remote control valves)	77,300	SF	\$	1.75	\$	135,275.00		
<u> </u>								\$	353,280.00
G.	Soil Preparation								
1.	Soil preparation and fine grading	111,535	SF	\$	0.75	\$	83,651.25		
L	Dispaking							\$	83,650.00
H. 1	Planting	10		¢	450.00	¢	27 000 00		
	Trees, 24" box	60	EA	\$	450.00	\$	27,000.00		
	Trees, 15 gal.	33	EA	\$	225.00		7,425.00		
	Shrubs and grasses	13,695	SF	\$	5.00		68,475.00		
4.	Groundcover	20,540	SF	\$	3.00	\$	61,620.00		

Estimate of Probable Construction Costs Orange Memorial Park Final Master Plan - Area 2

prepared for the City of South San Francisco

Final Master Plan - Area 2 prepared on: 2/09/2023

prepared by: DC

Item #	Description	Qty	Unit	 Cost	Item Total	Subtotal
5.	Mulch	34,235	SF	\$ 1.00	\$ 34,235.00	
6.	Turf from sod	77,300	SF	\$ 0.75	\$ 57,975.00	
7.	Palm tree, 15' BTH	4	EA	\$ 7,500.00	\$ 30,000.00	
						\$ 286,730.00
I.	Landscape Maintenance					
1.	Landscape Maintenance	3	MO	\$ 5,000.00	\$ 15,000.00	
						\$ 15,000.00
J.	Lighting and Electrical					
1.	Electrical service	1	EA	\$ 25,000.00	\$ 25,000.00	
2.	Pathway, parking, and landscape lights	ALLOW	LS	\$ 275,000.00	\$ 275,000.00	
						\$ 300,000.00
К.	Area Renovations					
1.	Renovate existing areas of the park that are	100,105	SF	\$ 35.00	\$ 3,503,675.00	
	not improved as part of the master plan					
						\$ 3,503,680.00
L.	Total Estimated Construction Costs					\$ 11,227,010.00
M.	Contingencies					
1.	Design contingency	ALLOW	20%	\$ 2,245,402.00	\$ 2,245,402.00	
2.	Bid contingency	ALLOW	10%	\$ 1,122,701.00	\$ 1,122,701.00	
3.	Construction contingency	ALLOW	10%	\$ 1,122,701.00	\$ 1,122,701.00	
	Inflation	ALLOW	6%	\$ 673,620.60	\$ 673,620.60	
						\$ 5,164,420.00

City of South San Francisco

prepared for the

prepared on: 2/09/2023
prepared by: DC

checked by: BF & ZK

ltem #	Description	Qty	Unit		Cost		Item Total	Subtotal
N.	Total Estimated Construction Costs & Contingencies							\$ 16,391,430.00
О.	Project Soft Costs							
1.	Construction Management Fee (planning, design, construction & close-out)	Allow	8.0%	\$	1,311,310.00	\$	1,311,310.00	
2.	Studies (topo, Geotech, traffic, environmental, etc.)	Allow	12%	\$	1,966,970.00	\$	1,966,970.00	
3.	Services (Special inspections & testing)	Allow	1%	\$	163,910.00	\$	163,910.00	
4.	Permits/Fees (Calwater, PG&E, Building/Plan Review, other)	Allow	3%	\$	491,740.00	\$	491,740.00	
5.	Preliminary design and public outreach		(com	plet	ed with master	r plan)	
6.	Design development	Allow	2.5%	\$	409,790.00	\$	409,790.00	
7.	Construction documents	Allow	10%	\$	1,639,140.00	\$	1,639,140.00	
8.	Construction administration	Allow	2.5%	\$	409,790.00	\$	409,790.00	
9.	Miscellaneous	Allow	1.0%	\$	163,910.00	\$	163,910.00	
								\$ 6,556,560
P.	TOTAL ESTIMATED PROJECT COST - AREA 2							\$ 22,947,990.00

Based on drawing titled "Preferred Concept Plan", dated "February 2023"

The above items, amounts, quantities, and related information are based on Callander Associates' judgment at this level document preparation and is offered only as reference data. Callander Associates Landscape Architecture, Inc. has no control over construction costs and related factors affecting costs, and advises the client that significant variation may occure between this estimate of probable construction costs and actual construction prices.

Estimate of Probable Construction Costs Orange Memorial Park Final Master Plan - Area 3

prepared on: 2/09/2023 prepared by: DC

tem #	Description	Qty	Unit		Cost		Item Total		Subtotal
Α.	Project Start-up								
	Bonding and mobilization	ALLOW	8%	\$	562,520.20	\$	562,520.20		
	Construction staking	ALLOW	LS	\$	35,000.00	\$	35,000.00		
3.	Temporary fencing	ALLOW	LS	\$	20,000.00	\$	20,000.00		
	Traffic control	ALLOW	LS	\$	25,000.00	\$	25,000.00		
								\$	642,520.00
В.	Demolition								
1.	Clear and grub	39,790	SF	\$	1.00	\$	39,790.00		
	Selective tree removal	ALLOW	LS	\$	40,000.00	\$	40,000.00		
3.	Asphalt and base rock removal	23,940	SF	\$	3.00	\$	71,820.00		
4.	Chainlink fence and gate removal	1,880	LF	\$	8.00	\$	15,040.00		
5.	Concrete and base rock removal	1,010	SF	\$	5.00	\$	5,050.00		
6.	Bridge removal	2	EA	\$	20,000.00	\$	40,000.00		
7.	Colma creek channel removal	58,890	SF	\$	20.00	\$	1,177,800.00		
8.	Irrigation equipment removal	ALLOW	LS	\$	20,000.00	\$	20,000.00		
9.	Miscellaneous demolition	ALLOW	LS	\$	25,000.00	\$	25,000.00		
								\$	1,434,500.00
C.	Earthwork and Grading								
1.	Rough grading + soil offhaul	ALLOW	LS	\$	1,500,000.00	\$	1,500,000.00		
2.	Colma creek restoration	ALLOW	LS	\$	1,000,000.00	\$	1,000,000.00		
3.	Storm water pollution prevention	ALLOW	LS	\$	50,000.00	\$	50,000.00		
4.	Drain line	380	LF	\$	80.00	\$	30,400.00		
		2	EA	\$	3,500.00	\$	7,000.00		
6.	Biotreatment areas (4% of impervious pavement	610	SF	\$	45.00	\$	27,450.00		
7.	Adjust utilities to grade	ALLOW	LS	\$	20,000.00	\$	20,000.00	*	
D	Site Construction							\$	2,634,850.00
	Site Construction	95	LF	¢	70.00	¢	((50.00		
	Concrete curb and gutter			\$	70.00	\$	6,650.00		
	Concrete pavement	14,680	SF	\$	16.00	\$	234,880.00		
	3	260	LF	\$	250.00	\$	65,000.00		
4.	Concrete seatwall	260	LF	\$	350.00	\$	91,000.00		
	Accent concrete pavement	500	SF	\$	24.00	\$	12,000.00		
	Colma creek bridge, Type 1	ALLOW	LS	\$	1,000,000.00	\$	1,000,000.00		
7.	Colma creek bridge, Type 2	ALLOW	LS	\$	500,000.00	\$	500,000.00	\$	1,909,530.00
E.	Site Furnishings							*	.,,0,,000.00
1.	Trash receptacle	3	EA	\$	1,000.00	\$	3,000.00		
3.	Wayfinding/park rules signage	6	EA	\$	2,500.00	\$	15,000.00		
4.	Area sign	2	EA	\$	4,000.00	\$	8,000.00		
5.	Bench	5	EA	\$	1,100.00	\$	5,500.00		
		10	EA	\$	600.00	\$	6,000.00		
8.	Removable bollard	2	EA	\$	900.00	\$	1,800.00		
9.	Boulders (medium to large)	100	EA	\$	1,000.00	\$	100,000.00		
								\$	139,300.00

Estimate of Probable Construction Costs Orange Memorial Park Final Master Plan - Area 3

prepared on: 2/09/2023 prepared by: DC

Item #	Description	Qty	Unit		Cost		Item Total	Subtotal
F.	Irrigation							
	Backflow preventer	1	EA	\$	8,000.00	\$	8,000.00	
	Point of connection - water	1	EA	.⊅ \$	2,500.00	.⊅ \$	2,500.00	
3.		1	EA	.⊅ \$	10,000.00	.⊅ \$	10,000.00	
-	Electrical point of connection	1	EA	\$	5,000.00	\$	5,000.00	
	Controller assembly	1	EA	\$	12,000.00	\$	12,000.00	
	Mainline piping including gate valve, quick coupling, master valve and flow sensor	880	LF	\$	20.00	\$	17,600.00	
7.	Irrigation system, shrub and groundcover areas (including remote control valve)	54,470	SF	\$	3.00	\$	163,410.00	
8.	Irrigation system, tree bubblers	160	EA	\$	100.00	\$	16,000.00	
								\$ 234,510.00
G.	Soil Preparation							
1.	Soil preparation and fine grading	54,470	SF	\$	0.75	\$	40,852.50	
								\$ 40,850.00
	Planting							
	Trees, 24" box	60	EA	\$	450.00	\$	27,000.00	
	Trees, 15 gal.	20	EA	\$	225.00	\$	4,500.00	
	Shrubs and grasses	21,790	SF	\$	5.00	\$	108,950.00	
	Groundcover	32,680	SF	\$	3.00	\$	98,040.00	
5.	Mulch	54,470	SF	\$	1.00	\$	54,470.00	
								\$ 292,960.00
I.	Landscape Maintenance							
1.	Landscape Maintenance	3	MO	\$	5,000.00	\$	15,000.00	
								\$ 15,000.00
J.	Lighting and Electrical							
	Electrical service	1	EA	\$	25,000.00	\$	25,000.00	
2.	Pathway, parking, and landscape lights	ALLOW	LS	\$	225,000.00	\$	225,000.00	
								\$ 250,000.00
К.	Total Estimated Construction Costs							\$ 7,594,020.00
L.	Contingencies							
	Design contingency	ALLOW	20%	\$	1,518,804.00	\$	1,518,804.00	
	Bid contingency	ALLOW	10%	\$	759,402.00	\$	759,402.00	
	Construction contingency	ALLOW	10%	\$	759,402.00	\$	759,402.00	
		ALLOW	6%	\$	455,641.20	\$	455,641.20	
								\$ 3,493,250.00
M.	Total Estimated Construction Costs & Contingencies							\$ 11,087,270.00

Estimate of Probable Construction Costs Orange Memorial Park Final Master Plan - Area 3

prepared on: 2/09/2023 prepared by: DC

checked by: BF & ZK

Item #	Description	Qty	Unit		Cost		Item Total	Subtotal
N.	Project Soft Costs							
1.	Construction Management Fee (planning, design, construction & close-out)	Allow	8.0%	\$	886,980.00	\$	886,980.00	
2.	Studies (topo, Geotech, traffic, environmental, etc.)	Allow	12%	\$	1,330,470.00	\$	1,330,470.00	
3.	Services (Special inspections & testing)	Allow	1%	\$	110,870.00	\$	110,870.00	
4.	Permits/Fees (Calwater, PG&E, Building/Plan Review, other)	Allow	3%	\$	332,620.00	\$	332,620.00	
5.	Preliminary design and public outreach		(com	plet	ed with master	^r plar	ר)	
6.	Design development	Allow	2.5%	\$	277,180.00	\$	277,180.00	
7.	Construction documents	Allow	10%	\$	1,108,730.00	\$	1,108,730.00	
8.	Construction administration	Allow	2.5%	\$	277,180.00	\$	277,180.00	
9.	Miscellaneous	Allow	1.0%	\$	110,870.00	\$	110,870.00	
								\$ 4,434,900
О.	TOTAL ESTIMATED PROJECT COST - AREA 3							\$ 15,522,170.00

Based on drawing titled "Preferred Concept Plan", dated "February 2023"

The above items, amounts, quantities, and related information are based on Callander Associates' judgment at this level document preparation and is offered only as reference data. Callander Associates Landscape Architecture, Inc. has no control over construction costs and related factors affecting costs, and advises the client that significant variation may occure between this estimate of probable construction costs and actual construction prices.

Estimate of Probable Construction Costs Orange Memorial Park Final Master Plan - Area 4

prepared on: 2/09/2023 prepared by: DC

ltem #	Description	Qty	Unit		Cost		Item Total	Subtotal
Α.	Project Start-up							
	Bonding and mobilization	ALLOW	8%	\$	167,813.64	\$	167,813.64	
	Construction staking	ALLOW	LS	\$	35,000.00		35,000.00	
3.		ALLOW	LS	\$	20,000.00		20,000.00	
4.		ALLOW	LS	\$	25,000.00		25,000.00	
		, LECON	20	Ŷ	20,000.00	Ŷ	20,000.00	\$ 247,810.0
В.	Demolition							,
1.	Clear and grub	47,545	SF	\$	1.00	\$	47,545.00	
2.	Selective tree removal	ALLOW	LS	\$	10,000.00	\$	10,000.00	
3.	Concrete and base rock removal	7,925	SF	\$	5.00	\$	39,625.00	
4.	Play structure removal	ALLOW	LS	\$	10,000.00	\$	10,000.00	
5.	Rubber surfacing removal	3,670	SF	\$	2.00	\$	7,340.00	
6.	Area signage removal	8	EA	\$	500.00	\$	4,000.00	
7.	Picnic shelter furnishing removal (picnic table, trash receptacles & bbq)	ALLOW	LS	\$	25,000.00	\$	25,000.00	
8.	Miscellaneous demolition	ALLOW	LS	\$	25,000.00	\$	25,000.00	
								\$ 168,510.0
C.	Earthwork and Grading							
1.	Rough grading, 6" avg. depth	1,095	CY	\$	80.00	\$	87,600.00	
2.	Storm water pollution prevention	ALLOW	LS	\$	50,000.00	\$	50,000.00	
3.	Utility point of connections, components, and pipelines	ALLOW	LS	\$	100,000.00	\$	100,000.00	
4.	Bioretention areas (4% of impervious pavement)	1,380	SF	\$	45.00	\$	62,100.00	
5.	Adjust utilities to grade	ALLOW	LS	\$	20,000.00	\$	20,000.00	
								\$ 319,700.0
D.	Site Construction							
1.	Asphalt pavement	17,185	SF	\$	8.00	\$	137,480.00	
2.	Play area curb	240	LF	\$	70.00	\$	16,800.00	
3.	Concrete pavement	10,190	SF	\$	16.00	\$	163,040.00	
4.	Accent concrete pavement	3,445	SF	\$	24.00	\$	82,680.00	
5.	Rubber surfacing	3,670	SF	\$	35.00	\$	128,450.00	
6.	Colma creek chainlink fence, 6' high	345	LF	\$	100.00	\$	34,500.00	
7.	0	1	EA	\$	250,000.00	\$	250,000.00	
8.	Picnic shelter renovation	ALLOW	LS	\$	100,000.00		100,000.00	
	Restroom renovation	ALLOW	LS	\$	100,000.00		100,000.00	
	Artist facility	1	EA	\$	150,000.00		150,000.00	
								\$ 1,162,950.0
Ε.	Site Furnishings							
1.	Picnic table (for picnic shelter only)	13	EA	\$	1,600.00	\$	20,800.00	
2.	Trash receptacle (for picnic shelter only)	9	EA	\$	1,000.00	\$	9,000.00	
3.	Park entry sign	1	EA	\$	20,000.00	\$	20,000.00	
4.		3	EA	\$	2,500.00		7,500.00	
	Area sign	8	EA	\$	4,000.00		32,000.00	

Estimate of Probable Construction Costs Orange Memorial Park Final Master Plan - Area 4

prepared on: 2/09/2023 prepared by: DC

tem #	Description	Qty	Unit	1	Cost	1	Item Total		Subtotal
6	Mutt mitt dispenser	3	EA	\$	650.00	\$	1,950.00		
0.		5	LA	Ψ	030.00	Ψ	1,930.00	\$	91,250.00
F.	Irrigation							+	71,200.00
	Irrigation modifications	2,060	SF	\$	10.00	\$	20,600.00		
	Backflow preventer	1	EA	\$	8,000.00	\$	8,000.00		
	Water meter	1	EA	\$	10,000.00	\$	10,000.00		
	Point of connection - water	1	EA	\$	2,500.00	\$	2,500.00		
	Electrical point of connection	1	EA	\$	5,000.00	\$	5,000.00		
6.	-	1	EA	\$	12,000.00	\$	12,000.00		
7.	Mainline piping including gate valve, quick coupling, master valve and flow sensor	745	LF	\$	45.00	\$	33,525.00		
8.	Irrigation system, shrub and groundcover areas (including remote control valves)	18,010	SF	\$	3.00	\$	54,030.00		
9.	Irrigation system, tree bubblers	52	EA	\$	100.00	\$	5,200.00		
								\$	150,860.00
G.	Soil Preparation								
1.	Soil preparation and fine grading	18,010	SF	\$	0.75	\$	13,507.50		
								\$	13,510.00
	Planting								
	Trees, 24" box	16	EA	\$	450.00	\$	7,200.00		
	Trees, 15 gal.	10	EA	\$	225.00	\$	2,250.00		
3.	Shrubs and grasses	7,204	SF	\$	5.00		36,020.00		
4.	Groundcover	10,806	SF	\$	3.00	\$	32,418.00		
5.	Mulch	18,010	SF	\$	1.00	\$	18,010.00		
								\$	95,900.00
I.	Landscape Maintenance								
1.	Landscape Maintenance	3	MO	\$	5,000.00	\$	15,000.00		
								\$	15,000.00
J.	Area Renovations	001170	05			.			
1.	Renovate existing areas of the park that are not improved as part of the master plan	234,170	SF	\$	20.00	\$	4,683,400.00		
								\$	4,683,400.00
K.	Total Estimated Construction Costs							\$	6,948,890.00
L.	Contingencies								
	Design contingency	ALLOW	20%	\$		\$	1,389,778.00		
	Bid contingency	ALLOW	10%	\$		\$	694,889.00		
	Construction contingency	ALLOW	10%	\$	694,889.00		694,889.00		
4.	Inflation	ALLOW	6%	\$	416,933.40	\$	416,933.40		
				1				\$	3,196,490.00

Estimate of Probable Construction Costs **Orange Memorial Park** Final Master Plan - Area 4

prepared on: 2/09/2023 prepared by: DC

checked by: BF & ZK

Item #	Description	Qty	Unit		Cost	1	Item Total	I	Subtotal
M.	Total Estimated Construction Costs & Contingencies							\$	10,145,380.00
N.	Project Soft Costs								
1.	Construction Management Fee (planning, design, construction & close-out)	Allow	8.0%	\$	811,630.00	\$	811,630.00		
2.	Studies (topo, Geotech, traffic, environmental, etc.)	Allow	12%	\$	1,217,450.00	\$	1,217,450.00		
3.	Services (Special inspections & testing)	Allow	1%	\$	101,450.00	\$	101,450.00		
4.	Permits/Fees (Calwater, PG&E, Building/Plan Review, other)	Allow	3%	\$	304,360.00	\$	304,360.00		
5.	Preliminary design and public outreach		(com	olete	ed with master	plar	າ)		
6.	Design development	Allow	2.5%	\$	253,630.00	\$	253,630.00		
7.	Construction documents	Allow	10%	\$	1,014,540.00	\$	1,014,540.00		
8.	Construction administration	Allow	2.5%	\$	253,630.00	\$	253,630.00		
9.	Miscellaneous	Allow	1.0%	\$	101,450.00	\$	101,450.00		
								\$	4,058,140
О.	TOTAL ESTIMATED PROJECT COST - AREA 4							\$	14,203,520.00

Based on drawing titled "Preferred Concept Plan", dated "February 2023"

The above items, amounts, quantities, and related information are based on Callander Associates' judgment at this level document preparation and is offered only as reference data. Callander Associates Landscape Architecture, Inc. has no control over construction costs and related factors affecting costs, and advises the client that significant variation may occure between this estimate of probable construction costs and actual construction prices.

prepared for the

City of South San Francisco

Estimate of Probable Construction Costs Orange Memorial Park Final Master Plan - Area 5

prepared on: 2/09/2023 prepared by: DC

Item #	Description	Qty	Unit		Cost	1	Item Total		Subtotal
A.	Project Start-up								
	Bonding and mobilization	ALLOW	8%	\$	448,155.80	\$	448,155.80		
	Construction staking	ALLOW	LS	\$	35,000.00	\$	35,000.00		
	Temporary fencing	ALLOW	LS	\$	20,000.00	\$	20,000.00		
	Traffic control	ALLOW	LS	\$	25,000.00	\$	25,000.00		
4.		ALLOW	LJ	φ	25,000.00	φ	23,000.00	\$	528,160.00
В.	Demolition							·	
1.	Clear and grub	145,355	SF	\$	1.00	\$	145,355.00		
2.	Selective tree removal	ALLOW	LS	\$	10,000.00	\$	10,000.00		
3.	Asphalt and base rock removal	68,465	SF	\$	3.00	\$	205,395.00		
4.	Chainlink fence and gate removal	2,690	LF	\$	10.00	\$	26,900.00		
5.	Gravel removal	22,425	SF	\$	2.00	\$	44,850.00		
6.	Artist studios removal	ALLOW	LS	\$	100,000.00	\$	100,000.00		
7.	Building removal	ALLOW	LS	\$	20,000.00	\$	20,000.00		
	Abandoned restroom building	ALLOW	LS	\$	10,000.00	\$	10,000.00		
	Irrigation equipment removal	ALLOW	LS	\$	25,000.00	\$	25,000.00		
	Miscellaneous demolition	ALLOW	LS	\$	25,000.00	\$	25,000.00		
								\$	612,500.00
C.	Earthwork and Grading								
1.	Rough grading, 6" avg. depth	4,375	CY	\$	80.00	\$	350,000.00		
2.	Storm water pollution prevention	ALLOW	LS	\$	50,000.00	\$	50,000.00		
3.	Utility point of connections, components and pipelines	ALLOW	LS	\$	250,000.00	\$	250,000.00		
4.	Biotreatment areas (4% of impervious pavement)	2,985	SF	\$	45.00	\$	134,325.00		
5.	Soil mitigation cap	ALLOW	LS	\$	500,000.00	\$	500,000.00		
6.	Adjust utilities to grade	ALLOW	LS	\$	20,000.00	\$	20,000.00		
								\$	1,304,330.00
D.	Site Construction								
1.	Asphalt pavement	27,390	SF	\$	8.00	\$	219,120.00		
2.	Parking lot striping	ALLOW	LS	\$	25,000.00	\$	25,000.00		
3.	Concrete curb and gutter	280	LF	\$	70.00	\$	19,600.00		
4.	Concrete pavement	39,885	SF	\$	16.00	\$	638,160.00		
5.	Accent concrete pavement	7,295	SF	\$	24.00	\$	175,080.00		
6.	Concrete seatwall	125	LF	\$	350.00	\$	43,750.00		
7.	Colma creek chainlink fence, 6' high	1,200	LF	\$	100.00	\$	120,000.00		
8.	Baseball chainlink fence, 10' high	1,230	LF	\$	150.00	\$	184,500.00		
9.	Dugout	4	EA	\$	20,000.00	\$	80,000.00		
	Backstop	2	EA	\$	60,000.00	\$	120,000.00		
	Infield mix	13,195	SF	\$	8.00	\$	105,560.00		
12.		1	EA	\$	150,000.00	\$	150,000.00		
13.	Restroom/concessions	1	EA	\$	500,000.00	\$	500,000.00		
				<u> </u>				\$	2,380,770.00

Estimate of Probable Construction Costs Orange Memorial Park Final Master Plan - Area 5

prepared on: 2/09/2023 prepared by: DC

tem #	Description	Qty	Unit		Cost		Item Total		Subtotal
E.	Site Furnishings								
	Picnic table	16	EA	\$	1,600.00	\$	25,600.00		
	Trash receptacle	10	EA	\$	1,000.00	\$	10,000.00		
	Drinking fountain	3	EA	\$	5,000.00	\$	15,000.00		
4.	Bicycle rack	5	EA	\$	1,000.00	\$	5,000.00		
5.	Barbecue	2	EA	\$	750.00	\$	1,500.00		
6.	Wayfinding/park rules signage	4	EA	\$	2,500.00	\$	10,000.00		
7.	Area sign	4	EA	\$	4,000.00	\$	16,000.00		
8.	Bench	4	EA	\$	1,100.00	\$	4,400.00		
9.	Mutt mitt dispenser	2	EA	\$	650.00	\$	1,300.00		
10.	Bleachers	4	EA	\$	20,000.00	\$	80,000.00		
11.	Permanent Bollard	5	EA	\$	600.00	\$	3,000.00		
	Removable bollard	2	EA	\$	900.00	\$	1,800.00		
	Youth soccer goal	2	EA	\$	2,500.00	\$	5,000.00		
14.	Foul pole	4	EA	\$	7,000.00	\$	28,000.00		
	Baseball bases	8	EA	\$	1,500.00	\$	12,000.00		
	Dugout bench	4	EA	\$	2,500.00	\$	10,000.00		
17.	Storage unit	1	EA	\$	20,000.00	\$	20,000.00		
								\$	248,600.00
F.	Irrigation								
	Backflow preventer	1	EA	\$	8,000.00	\$	8,000.00		
	Point of connection - water	1	EA	\$	2,500.00	\$	2,500.00		
	Water meter	1	EA	\$	10,000.00	\$	10,000.00		
	Electrical point of connection	1	EA	\$	5,000.00	\$	5,000.00		
	Controller assembly	1	EA	\$	12,000.00	\$	12,000.00		
5.	Mainline piping including gate valve, quick coupling, master valve and flow sensor	1,230	LF	\$	20.00	\$	24,600.00		
	Irrigation system, shrub and groundcover areas (including remote control valve)	26,170	SF	\$	3.00	\$	78,510.00		
	Irrigation system, tree bubblers	156	EA	\$	100.00	\$	15,600.00		
8.	Irrigation system , turf areas (including remote control valve)	114,860	SF	\$	1.75	\$	201,005.00		
								\$	357,220.00
	Soil Preparation			-					
1.	Soil preparation and fine grading	141,030	SF	\$	0.75	\$	105,772.50		
	Dianting							\$	105,770.00
	Planting	۲.	٢.	¢	150.00	¢	20.250.00		
	Trees, 24" box	65	EA	\$	450.00	\$	29,250.00		
	Trees, 15 gal.	30	EA	\$	225.00	\$	6,750.00		
	Shrubs and grasses Groundcover	10,470 15,700	SF SF	\$	5.00	\$	52,350.00		
	Mulch		SF	\$	3.00	\$	26,170.00		
	Turf from sod	26,170	SF	\$	1.00 0.75	\$ \$	86,145.00		
Ο.		114,860	SF	\$	0.75	Ф	00,145.00	1	

Estimate of Probable Construction Costs Orange Memorial Park Final Master Plan - Area 5

prepared for the City of South San Francisco

prepared on: 2/09/2023

tem #	Description	Qty	Unit	-	Cost		Item Total		Subtotal
Ι.	Landscape Maintenance								
1.		3	МО	\$	5,000.00	\$	15,000.00		
		0	MIG	Ŷ	0,000.00	Ŷ	10,000.00	\$	15,000.00
J.	Lighting and Electrical							Ψ	10,000.00
	Electrical service	1	EA	\$	25,000.00	\$	25,000.00		
2.	Pathway, parking, and landscape lights	ALLOW	LS	\$	225,000.00	\$	225,000.00		
	51 5 1 5							\$	250,000.00
К.	Area Renovations								
1.	Renovate existing areas of the park that are not improved as part of the master plan	8,445	SF	\$	35.00	\$	295,575.00		
								\$	295,580.00
L.	Total Estimated Construction Costs							\$	6,345,700.00
M.	Contingencies								
1.	Design contingency	ALLOW	20%	\$	1,269,140.00	\$	1,269,140.00		
2.	Bid contingency	ALLOW	10%	\$	634,570.00	\$	634,570.00		
n	Construction contingency	ALLOW	10%	\$	634,570.00	\$	634,570.00		
3.			6%	\$	380,742.00	\$	380,742.00		
-	Inflation	ALLOW	070	Ψ	300,742.00				
-	Inflation	ALLOW	0 %	Ψ	300,742.00			\$	2,919,020.00
-	TOTAL ESTIMATED CONSTRUCTION COSTS & CO			Ψ	300,742.00			\$ \$	2,919,020.00 9,264,720.00
4.				Ψ 	500,742.00				
4. N. O.	TOTAL ESTIMATED CONSTRUCTION COSTS & CO			\$	(0.60)		(68,916.00)		
4. N. O. 1.	TOTAL ESTIMATED CONSTRUCTION COSTS & CO Add Alternate	DNTINGENCIE	S						
4. N. O. 1. 2.	TOTAL ESTIMATED CONSTRUCTION COSTS & CO Add Alternate Deduct turf from sod	NTINGENCIE 114,860	S S SF	\$	(0.60)	\$	(68,916.00)		
4. N. O. 1. 2. 3.	TOTAL ESTIMATED CONSTRUCTION COSTS & CO Add Alternate Deduct turf from sod Deduct infield mix	NTINGENCIE 114,860 13,195	S S SF SF	\$	(0.60) (8.00)	\$	(68,916.00) (105,560.00)		
4. N. O. 1. 2. 3. 4.	TOTAL ESTIMATED CONSTRUCTION COSTS & CO Add Alternate Deduct turf from sod Deduct infield mix Artificial turf	NTINGENCIE 114,860 13,195 114,860	S SF SF SF SF	\$\$\$	(0.60) (8.00) 14.00	\$ \$ \$	(68,916.00) (105,560.00) 1,608,040.00		
4. N. O. 1. 2. 3. 4. 5.	TOTAL ESTIMATED CONSTRUCTION COSTS & CO Add Alternate Deduct turf from sod Deduct infield mix Artificial turf Muti-purpose field lighting	NTINGENCIE 114,860 13,195 114,860 1	S SF SF SF EA	\$ \$ \$ \$ \$	(0.60) (8.00) 14.00 450,000.00	\$ \$ \$ \$	(68,916.00) (105,560.00) 1,608,040.00 450,000.00		
4. N. O. 1. 2. 3. 4. 5.	TOTAL ESTIMATED CONSTRUCTION COSTS & CO Add Alternate Deduct turf from sod Deduct infield mix Artificial turf Muti-purpose field lighting Multi-purpose field striping	114,860 13,195 114,860 1 114,860 1 Allow	S S SF SF SF EA LS	\$ \$ \$ \$ \$ \$ \$	(0.60) (8.00) 14.00 450,000.00 15,000.00	\$ \$ \$ \$ \$	(68,916.00) (105,560.00) 1,608,040.00 450,000.00 15,000.00	\$	9,264,720.00
4. N. O. 1. 2. 3. 4. 5. 6. P.	TOTAL ESTIMATED CONSTRUCTION COSTS & CO Add Alternate Deduct turf from sod Deduct infield mix Artificial turf Muti-purpose field lighting Multi-purpose field striping Deduct soil mitigation cap	114,860 13,195 114,860 1 114,860 1 Allow	S S SF SF SF EA LS	\$ \$ \$ \$ \$ \$ \$	(0.60) (8.00) 14.00 450,000.00 15,000.00	\$ \$ \$ \$ \$	(68,916.00) (105,560.00) 1,608,040.00 450,000.00 15,000.00	\$	9,264,720.00
4. N. O. 1. 2. 3. 4. 5. 6. P. 1.	TOTAL ESTIMATED CONSTRUCTION COSTS & CO Add Alternate Deduct turf from sod Deduct infield mix Artificial turf Muti-purpose field lighting Multi-purpose field striping Deduct soil mitigation cap Project Soft Costs Construction Management Fee (planning,	114,860 13,195 114,860 1 Allow Allow	SF SF SF EA LS SF	\$ \$ \$ \$ \$ \$ \$	(0.60) (8.00) 14.00 450,000.00 15,000.00 (400,000.00)	\$ \$ \$ \$ \$	(68,916.00) (105,560.00) 1,608,040.00 450,000.00 15,000.00 (400,000.00)	\$	9,264,720.00
4. N. 0. 1. 2. 3. 4. 5. 6. P. 1. 2.	TOTAL ESTIMATED CONSTRUCTION COSTS & CO Add Alternate Deduct turf from sod Deduct infield mix Artificial turf Muti-purpose field lighting Multi-purpose field striping Deduct soil mitigation cap Project Soft Costs Construction Management Fee (planning, design, construction & close-out) Studies (topo, Geotech, traffic,	NTINGENCIE 114,860 13,195 114,860 1 Allow Allow Allow	SF SF SF EA LS SF 8.0%	\$ \$ \$ \$ \$ \$ \$ \$	(0.60) (8.00) 14.00 450,000.00 15,000.00 (400,000.00) 119,880.00	\$ \$ \$ \$ \$ \$	(68,916.00) (105,560.00) 1,608,040.00 450,000.00 (400,000.00) (400,000.00)	\$	9,264,720.00
4. N. 0. 1. 2. 3. 4. 5. 6. P. 1. 2.	TOTAL ESTIMATED CONSTRUCTION COSTS & CO Add Alternate Deduct turf from sod Deduct infield mix Artificial turf Muti-purpose field lighting Multi-purpose field striping Deduct soil mitigation cap Project Soft Costs Construction Management Fee (planning, design, construction & close-out) Studies (topo, Geotech, traffic, environmental, etc.) Services (Special inspections & testing)	Allow Allow	SF SF SF EA LS SF 8.0%	\$ \$ \$ \$ \$ \$ \$ \$ \$ \$ \$ \$ \$ \$ \$ \$ \$ \$ \$	(0.60) (8.00) 14.00 450,000.00 15,000.00 (400,000.00) 119,880.00 179,830.00	\$ \$ \$ \$ \$ \$ \$ \$	(68,916.00) (105,560.00) 1,608,040.00 450,000.00 15,000.00 (400,000.00) 119,880.00 179,830.00	\$	9,264,720.00
4. N. 0. 1. 2. 3. 4. 5. 6. P. 1. 2. 3. 4. 3. 4. 5. 6. 4. 5. 6. 7. 8. 7. 8. 7. 7. 7. 7. 7. 7. 7. 7. 7. 7	TOTAL ESTIMATED CONSTRUCTION COSTS & CO Add Alternate Deduct turf from sod Deduct infield mix Artificial turf Muti-purpose field lighting Multi-purpose field striping Deduct soil mitigation cap Project Soft Costs Construction Management Fee (planning, design, construction & close-out) Studies (topo, Geotech, traffic, environmental, etc.) Services (Special inspections & testing) Permits/Fees (Calwater, PG&E, Building/Plan	NTINGENCIES 114,860 13,195 114,860 1 Allow Allow Allow Allow	SF SF SF EA LS SF 8.0% 12% 1% 3%	\$ \$ \$ \$ \$ \$ \$ \$ \$ \$ \$ \$ \$ \$ \$ \$ \$ \$ \$	(0.60) (8.00) 14.00 450,000.00 15,000.00 (400,000.00) (400,000.00) 119,880.00 179,830.00 14,990.00	\$ \$ \$ \$ \$ \$ \$ \$ \$ \$ \$ \$ \$ \$ \$ \$ \$ \$ \$	(68,916.00) (105,560.00) 1,608,040.00 450,000.00 (400,000.00) (400,000.00) 119,880.00 119,880.00 179,830.00 14,990.00 44,960.00	\$	9,264,720.00
4. N. O. 1. 2. 3. 4. 5. 6. P. 1. 2. 3. 4. 5. 5. 5. 5. 6. 7. 7. 7. 7. 7. 7. 7. 7. 7. 7	TOTAL ESTIMATED CONSTRUCTION COSTS & CO Add Alternate Deduct turf from sod Deduct infield mix Artificial turf Muti-purpose field lighting Multi-purpose field striping Deduct soil mitigation cap Project Soft Costs Construction Management Fee (planning, design, construction & close-out) Studies (topo, Geotech, traffic, environmental, etc.) Services (Special inspections & testing) Permits/Fees (Calwater, PG&E, Building/Plan Review, other)	NTINGENCIES 114,860 13,195 114,860 1 Allow Allow Allow Allow	SF SF SF EA LS SF 8.0% 12% 1% 3%	\$ \$ \$ \$ \$ \$ \$ \$ \$ \$ \$ \$ \$ \$ \$ \$ \$ \$ \$	(0.60) (8.00) 14.00 450,000.00 (400,000.00) (400,000.00) 119,880.00 119,880.00 179,830.00 14,990.00 44,960.00	\$ \$ \$ \$ \$ \$ \$ \$ \$ \$ \$ \$ \$ \$ \$ \$ \$ \$ \$	(68,916.00) (105,560.00) 1,608,040.00 450,000.00 (400,000.00) (400,000.00) 119,880.00 119,880.00 179,830.00 14,990.00 44,960.00	\$	9,264,720.00

Estimate of Probable Construction Costs Orange Memorial Park Final Master Plan - Area 5

prepared for the City of South San Francisco

Final Master Plan - Area 5 prepared on: 2/09/2023

pre	pare	d	b	y:	DC

checked by: BF & ZK

nstruction administration								
struction administration								
suucion aunimisialion	Allow	2.5%	\$	231,620.00	\$	231,620.00		
cellaneous	Allow	1.0%	\$	92,650.00	\$	92,650.00		
							\$	1,842,020.00
AL ESTIMATED PROJECT COSTS- AREA	5 - NATURAL TURF						\$	11,106,740.00
AL ESTIMATED PROJECT COSTS- AREA	5 - SYNTHETIC TURI	F					\$	12,451,589.00
4	L ESTIMATED PROJECT COSTS- AREA	L ESTIMATED PROJECT COSTS- AREA 5 - NATURAL TURF	L ESTIMATED PROJECT COSTS- AREA 5 - NATURAL TURF	L ESTIMATED PROJECT COSTS- AREA 5 - NATURAL TURF	L ESTIMATED PROJECT COSTS- AREA 5 - NATURAL TURF	L ESTIMATED PROJECT COSTS- AREA 5 - NATURAL TURF	L ESTIMATED PROJECT COSTS- AREA 5 - NATURAL TURF	L ESTIMATED PROJECT COSTS- AREA 5 - NATURAL TURF \$

The above items, amounts, quantities, and related information are based on Callander Associates' judgment at this level document preparation and is offered only as reference data. Callander Associates Landscape Architecture, Inc. has no control over construction costs and related factors affecting costs, and advises the client that significant variation may occure between this estimate of probable construction costs and actual construction prices.

APPENDIX F

Park Materials Board

PARK MATERIALS BOARD TREES



Acer rubrum 'Red Sunset' Red Sunset Red Maple



Bronze Loquat



Lagerstroemia indica 'Muskogee' Muskogee Crape Myrtle



Platanus acerifolia 'Columbia' Columbia London Plane Tree



Elegant Water Gum



Myrica californica Pacific Wax Myrtle



Pistacia chinensis 'Keith Davey' Chinese Pistache



Magnolia x soulangeana Saucer Magnolia



Tristania conferta Brisbane Box



Quercus agrifolia Coast Live Oak

PARK = ORANGE MEMORIAL PARK MASTER PLAN



Quercus suber Cork Oak



PARK MATERIALS BOARD

SHURBS, GRASSES & GROUNDCOVERS



Agave 'Blue Flame' Blue Flame Agave



Agave 'Blue Glow' Blue Glow Agave



Bouteloua gracilis Blonde Ambition Blue Grama Grass



Carex tumulicola Berkeley Sedge



Ceanothus griseus horizontalis 'Yankee Point' Yankee Point Ceanothus



Cistus salvifolius Sageleaf Rockrose



Cistus skanbergii Pink Rockrose



Coprosma x kirkii **Creeping Mirror Plant**



Cotoneaster dammeri 'Lowfast' **Bearberry Cotoneaster**



Leucadendron 'Safari Sunset' Safari Conebush



Erigeron karvinskianus Mexican Daisy



Festuca glauca Blue Fescue

PARK = ORANGE MEMORIAL PARK MASTER PLAN



Grevillea noellii Noell Grevillea



Hesperaloe parviflora Red Yucca



Muhlenbergia rigens Deer Grass





PARK MATERIALS BOARD

SHURBS, GRASSES & GROUNDCOVERS



Nandina domestica 'Firepower' Heavenly Bamboo 'Firepower'



Lantana montevidensis Trailing Lantana



Lavandula angustifolia English Lavender



Limonium perezii Sea Lavender



Phormium tenax New Zealand Flax



Prunus caroliniana Carolina Cherry Laurel



Yucca Filamentosa 'Color Guard' Adam's Needle

ORANGE MEMORIAL PARK MASTER PLAN



PARK MATERIALS BOARD

SITE FURNISHINGS



Pedestrian Bridge - Type 1



Pedestrian Bridge - Type 2



Shade Shelter



Market Walk Shelter



Large Barbecue



Bench - Black



Picnic Table - Black



Concrete seatwall



Pedestrian Light



Drinking Fountain - Black



Trash Receptacle - Black



Small Barbecue

ORANGE MEMORIAL PARK MASTER PLAN



Bleacher





Bicycle Rack - Stainless Steel





Bollard - Stainless Steel



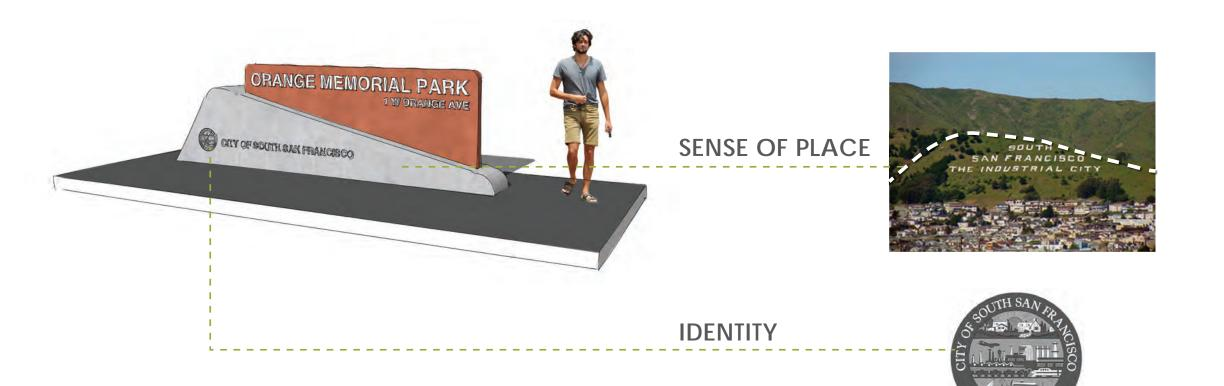
APPENDIX G

Signage Program

INSPIRATION IMAGERY



SIGNAGE FAMILY - ENTRY SIGN



SIGNAGE FAMILY

